# Worcestershire Archive and Archaeology Service

Providing specialist information and advice to the public, local authorities and developers



# Historic Environment Record Search

Aldington Parish

15th January 2014





# Historic Environment Record Search

Aldington Parish Author: Nash, A

Date of Issue: 15-01-2014

# Contents:

Introduction to the Historic Environment Record (HER)	2
The HER data and documentation	3
Guidelines for access	4
Archaeological summary for the search area	6
Statutory and other designations	7
Glossary	8
Worcestershire HER News and Events	9

Historic and modern Ordnance Survey map(s) with HER data The HER short report The HER full reports for each HER record

The HER search results are valid for 3 months from the date of issue as the HER is being updated with new sites of archaeological importance.

Historic Environment Record The Hive Sawmill Walk The Butts Worcester WRI 3PB

Telephone: 01905 765560

Email: <a href="mailto:archaeology@worcestershire.gov.uk">archaeology@worcestershire.gov.uk</a>
Online: <a href="mailto:www.worcestershire.gov.uk/archaeology">www.worcestershire.gov.uk/archaeology</a>

The Worcestershire Archive and Archaeology Service is a Registered Organisation with the Institute for Archaeologists.



#### Cover Illustration:

Eckington Bridge (WSM01415), with Parson's Folly (WSM07535) atop Kemerton Camp (WSM03943) Image kindly provided by, and copyright of Adam Stanford of *Aerial-Cam* (www.aerial-cam.co.uk)

# An Historic Environment Record Search for Aldington Parish

This document contains your Historic Environment Record search for Aldington Parish. The following pages will provide an overview of our service alongside an explanation of the documentation included and guidance on its use. This is followed by an archaeological summary for your search area including a list of statutory designations, historic and modern mapping including the HER records, and finally the reports from individual records.

The Worcestershire Historic Environment Record (HER) is the largest collection of archaeological information in the County with details of over 26,000 sites, buildings, finds, and landscapes alongside information on past archaeological research and investigations. These records hold information on a vast and diverse array of archaeological remains, from Iron Age Hillforts to Second World War pillboxes. The HER is held in a database linked to a Geographical Information System (GIS), a computer mapping system designed to allow users to collect, manage and analyse large volumes of spatially referenced data. When you request information from us we carry out a search around a grid reference supplied by you, withdrawing all the records within that area from the database and allowing us to produce reports and mapping which fulfil your requirements. Our standard search radius is 500m from your specified location; however, we are able to undertake searches of more defined extents if requested. We are also able to provide information for records of particular types or dates such as a search for Neolithic enclosures.

The Historic Environment Record can be an ideal starting point if you are interested in researching your local area or a particular period of Worcestershire's past. While we can provide reports in digital format or by post, we encourage you to visit us in person to examine the large quantities of additional information stored in our offices, including banks of filing cabinets with detailed information on thousands of sites, and hundreds of aerial photographs covering large swathes of the county. In addition, the service has a reference library with general and specialist texts on British archaeology alongside an online collection of archaeological reports regarding Worcestershire's heritage accessible at <a href="https://www.worcestershire.gov.uk/archaeology/library">www.worcestershire.gov.uk/archaeology/library</a>. Finally, many of the archaeologists working at our offices are very knowledgeable about particular places, or are specialists in certain subjects or periods and are keen to help independent researchers.

The potential value of our records to your research may not however be restricted to an initial assessment of a particular area. We believe an appreciation of the historic form of landscapes is vital to understanding the people that occupied them; allowing us to contextualise and therefore improve our understanding of past activity. Our records and historic mapping can be used to understand these historic environments providing either fresh perspectives upon people and places identified through documentary research, or reconstructing historic landscapes to be populated through further research. We therefore strongly recommend consulting our archive service if you have not already done so on 01905 766 351 or RecordOffice@worcestershire.gov.uk.

If you require additional information or assistance we encourage you to contact or visit us at The Hive. Many of our records are also now available online with the Heritage Gateway at <a href="https://www.heritagegateway.org.uk">www.heritagegateway.org.uk</a>.

We would be extremely grateful to receive new information that may emerge during the course of your research in order for us to continue improving the scope, quality and reliability of Worcestershire's Historic Environment Record.

# The HER Data and Documentation

This document contains two types of report:

The Single Line or Short Report — this provides the basic information: the WSM Number, the Name/Title of the Record, the monument type, the date range and finally the National Grid Reference (the WSM number is the unique number given to each record within the HER).

The Full Report – this provides the above information plus a more detailed description of the monument/site/find/fieldwork etc. It also contains the sources and references that the record is based upon and gives its relationship (if any) to other associated sites. A 'full' report is not definitive and all sources mentioned should be consulted to gain a full understanding of the record. Each source has a unique SWR number which can be used to locate it within our offices or within our online library <a href="https://www.worcestershire.gov.uk/archaeology/library">www.worcestershire.gov.uk/archaeology/library</a> if available.

This report also contains maps of the locations of the HER records. There are three forms of mapping available:

# Modern Maps with HER Records

The maps will show the location of all the sites in the report, labelled with the WSM number. Please note: The labels only give the approximate location of the sites and monuments. The reason for this is that if there is more than one record for a location or there are lots of sites in close proximity – i.e. on a street of historic houses – then the labels overlie each other and cannot be read. We, therefore, move or adjust the labels very slightly to make them easier to see. To get the precise location you must use the grid reference. The HER is set up with a number of themes or layers. Each theme contains a different type of record e.g. Historic Buildings or Excavations. This allows us to switch the various themes on and off to look at different types of record separately. The various themes are colour coded to make them easily identifiable and can be seen within the legend of each map.

## Historic Maps

We can supply copies of Landmark Digital mapping based on 1-, 2-, 3- and 4- Edition Ordnance Survey maps. These are drawn from several maps and are referred to as Epochs <u>not</u> Editions. It is important to note that Copyright restrictions mean that they <u>must <u>not</u> be used in any report and <u>are for research purposes only.</u> If you have requested these they will be included below.</u>

# **GIS Shape Files**

If you have access to a GIS system we can provide site location data as ESRI shapefiles for your own use as an alternative to the aforementioned mapping. This is the best way of sending and receiving complex spatial information. In built up areas where there are a large number of records, the data will be sent out in several files. We will provide site location data as individually themed shape files for each type of record.

#### Maps included in this report are:

- 1. 1887 1st Edition Ordnance Survey, © Crown Copyright.
- 2. 1905 2nd Edition Ordnance Survey, © Crown Copyright.
- 3. 1938 4th Edition Ordnance Survey, © Crown Copyright.
- 4. 1954 1963 5th Edition Ordnance Survey, © Crown Copyright.
- 5. Modern Ordnance Survey map showing HER features: Monuments, © Crown Copyright.
- 6. Modern Ordnance Survey map showing HER features: Historic Buildings, © Crown Copyright.
- 7. Modern Ordnance Survey map showing HER features: Archaeological Events, © Crown Copyright.

# **Guidelines for Access**

The HER was set up as a planning tool 30 years ago and contained the minimum level of data. Since then the records have been added to and enhanced over the years as more information has come to light. The records, therefore, vary greatly in their detail and accuracy. We are constantly updating and improving these records, however, they are compiled from a range of sources of varying quality and the information they contain should not be seen as definitive. We cannot accept responsibility for the accuracy of any information supplied and the user must accept that information may be outdated or inaccurate. The HER search results will remain valid for 3 months only from the date of production, because the HER is constantly being updated as new sites of archaeological importance are identified.

We will provide details of Scheduled Ancient Monuments, along with maps showing their locations. The boundaries shown on our maps are intended to be a guide only and the precise location of any SAM must be obtained from English Heritage.

When information is provided in advance of metal detecting, the detectorist must agree to report detailed information for all finds, including an eight or ten figure grid reference, to the Portable Antiquities Scheme (via Angie Bolton, Finds Liaison Officer for Worcestershire and Warwickshire on 01905 721130 or <a href="mailto:abolton@worcester.gov.uk">abolton@worcester.gov.uk</a>)

The sources referenced in the reports should be consulted in order to fully understand the nature of the archaeology in your search area. While the majority of these reports can now be accessed online at <a href="https://www.worcestershire.gov.uk/archaeology/library">www.worcestershire.gov.uk/archaeology/library</a>, other sources may need to be consulted at the HER offices, and we recommend that you come visit the HER office once you have received your search results to consult all the sources mentioned along with other more general information that we hold.

The modern rural and urban environment is the product of millennia of change and development, producing dynamic landscapes of distinct historical character. **Historic Landscape Characterisation** (HLC) aims to holistically identify and map these character areas through examination of their current and preceding forms, facilitating a deeper understanding and appreciation of a landscape's evolution through time, and contextualising archaeological features within their contemporary landscape settings. Combining HLC and HER data can therefore provide a valuable tool for the research into many archaeological features and landscapes.

If your site is within, or close to, one of the 'Central Marches Historic Towns', you should consult the CMHTS report for that town. These can be found at <a href="https://www.worcestershire.gov.uk/archaeology/library">www.worcestershire.gov.uk/archaeology/library</a> and relate to the following towns: Alvechurch, Bewdley & Wribbenhall, Broadway, Bromsgrove, Clifton-Upon-Teme, Droitwich, Evesham & Bengeworth, Kidderminster, Pershore, Redditch, Stourport-on-Severn, Tenbury Wells and Upton-Upon-Severn.

If your search area includes a Historic Farmstead or Outfarm, as identified by English Heritage's 'Historic Farmsteads Project', you should consult the current project publications, including the County summary, online at <a href="http://www.english-heritage.org.uk/professional/research/landscapes-and-areas/characterisation/West-Midlands-Farmsteads-Landscapes-Project">http://www.english-heritage.org.uk/professional/research/landscapes-and-areas/characterisation/West-Midlands-Farmsteads-Landscapes-Project</a>.

# Diversity and Disability

Worcestershire County Council is committed to offering equal access to its services to all members of the community. We recognise that some of our customers will have particular communication needs, and we endeavor to provide services befitting to their individual requirements. This document can be made available in alternative formats (large print, audio tape, computer disk, and Braille) and in other languages (including British Sign Language) on request from the Corporate Equality and Diversity Team, County Hall, Spetchley Road,

Worcester, WR5 2NP, telephone 01905 766 938, email <u>E&D@worcestershire.gov.uk</u>. We also have staff trained in providing effective and appropriate face-to-face services to the deaf, deafblind, deafened, hard of hearing or speech-impaired customers; those with learning disabilities; and customers who need help communicating in English.

# Copyright

Sources referenced in the HER may require permission from the copyright holder for reproduction. This is often a third party. In these instances, the onus is on you to obtain permission for reproduction from the relevant person(s). The HER accepts no responsibility for any user making unauthorized copies of such documents. In some instances the HER has been granted permission by the copyright holder to give out a copy of a source for reference only. In these instances, you must not copy, pass on or publish that source without permission from the copyright holder. If Ordnance Survey maps are included in this report, then they are for reference only and require copyright permission from The Ordnance Survey for any reproduction.

Many of the sources used within the HER are 'grey literature' reports, produced through the modern planning and development process. Worcestershire HER holds its 'grey literature' library on the Online Archaeology Library (OAL). These sources can downloaded directly from within the HER Search Report provided, however, before doing so please take note of the following copyright statement:

All reports that are produced via the development control process are considered to be within the public domain. However, copyright restrictions (particularly with regard to Ordnance Survey mapping) or the inclusion of confidential or commercially sensitive information means that not all reports can be made freely available over the internet. Other reports have been excluded by request of the copyright holder. The metadata for reports that cannot be accessed online has been included, but you must visit either our offices or Worcester City to view these reports.

The development of an online library can only be achieved if the organisations that supply data can be assured that their own rights are protected. Consequently, use of the library is covered by a variety of legal instruments to protect us, our users and those who supply data to us.

Online Archaeology Library Terms and Conditions: http://www.worcestershire.gov.uk/cms/pdf/copyright.pdf

#### **Planning**

National Planning Policy Framework (NPPF) was published in 2012 replacing Planning Policy Statement 5: Planning for the Historic Environment (PPS5). It sets out the Government's planning policies, including those on the conservation of the historic environment. If your search is in advance of a planning application, you may be required to describe the significance of any heritage assets affected, including the contribution made by their setting, in accordance Paragraph 128 of NPPF and the Local Authority's Local Plan. In order to do so you will be required to undertake a commercial search of the HER. Please contact us if you require this service or further advice in relation to planning policy and archaeology.

# Frequently Asked Questions

Where is the HER located and when are you open? We can be found on floor 2 of The Hive, Sawmill Walk, The Butts, Worcester, WRI 3PB

We are available via phone or email Monday to Friday between 9am and 4pm. You can arrange to discuss your research with an archaeologist within our opening hours by appointment. These can be booked in half-hour slots, the first of which is free of charge but subsequent appointments will incur a nominal fee. The Hive is open from 8:30am to 10pm seven days a week with many of our resources accessible via self-service during these hours.

Monday	11:30 – 16:00	Thursday	11:30 – 16:00
Tuesday	11:30 — 16:00	Friday	11:30 – 16:00

9:30 - 12:00 (2<sup>nd</sup> and 4<sup>th</sup> of the month)

Can you provide a physical copy of this document and/or the sources mentioned within? Yes, but only within The Hive and this will incur a small printing cost.

# Can you provide information for Worcester City?

Archaeological records for the City of Worcester are held by the Worcester City Historic Environment Record. They are contactable on 01905 721 132 or by email at <a href="mailto:archaeology@worcester.gov.uk">archaeology@worcester.gov.uk</a>. In some instances we can answer simple queries on sites within the city, but if you wish for detailed information you will need to contact the city HER. We can book appointments for you with the City HER officer on Tuesdays in The Hive.

# What happens if my search area crosses county boundaries?

While we occasionally hold records which cross county boundaries, you will need to contact the HER for the relevant county and request a separate search. The contact details for our surrounding counties are as follows:

Birmingham:	0121 464 7797	Mike.Hodder@birmingham.gov.uk
Dudley:	01384 814 136	Pete.Boland@dudley.gov.uk
Gloucestershire:	01452 425 705	archaeology.smr@gloucestershire.gov.uk
Herefordshire:	01432 260 130	smrenquiries@herefordshire.gov.uk
Shropshire:	01743 252 573	Historic.environment@shropshire.gov.uk
Staffordshire:	01785 277 281	HER@staffordshire.gov.uk
Warwickshire:	01926 412 734	sitesandmonuments@warickshire.gov.uk

# Archaeological Summary for Aldington Parish

An HER search was carried out on Aldington Parish on 15th January 2014. Within the parish lie 15 historic buildings, 7 of which are listed. These buildings range in date from the 17th to the 20th centuries with the listed buildings centred on the village.

The historic landscape is one of predominately Parliamentary enclosure with moderate boundary loss. The historic maps demonstrate that significant numbers of orchards and nurseries cover the majority of the parish from the late 19th to early 20th centuries. There is very little tree cover in the form of woodland or hedgerow trees within the area. The village of Aldington itself lies within a conservation area although the rest of the parish demonstrates very little above ground archaeology. Evidence of Roman occupation has been found in the southern tip of the parish with some palaeoenvironmental remains demonstrating the potential for further remains well below plough depth. The LiDAR survey of the area shows ridge and furrow although this does not appear to be visible on aerial photographs of the parish. The village itself is mentioned in the Domesday Book and this, combined with the ridge and furrow reflect the medieval period in the parish.

Archaeological work within the parish has been limited and comprises small pieces of work scattered throughout the county. The full list of archaeological events is included with this report.

HER Record	Number of Records*
Buildings	15
Findspots	X
Geology	Х
Hedgerows	X
Landscape Components	X
Monuments	20
Parish Records	15
Parks and Gardens	2
Placenames	X
Archaeological Events	23
-	[75]

<sup>\*</sup> Please note an absence of archaeological sites in a particular area should <u>not</u> necessarily be interpreted as an absence of archaeology. It may be that surviving archaeology has not been identified in the HER for a number of reasons. If it is thought likely that archaeology could exist in such an area, then the HER team will inform you of this.

# Statutory and other Designations

# Scheduled Ancient Monuments (SAM)

Scheduled monuments are those considered to be monuments of national importance. There are no Scheduled areas within the search area.\*

#### **Listed Buildings**

The Secretary of State for Culture, Media and Sport holds a List of Buildings of Special Architectural or Historic Interest, considered to be of national importance. Compiled under the Planning (Listed Buildings and Conservation Areas) Act 1990, the List includes structures from boundary walls and telephone boxes to cathedrals. There are 7 Listed Buildings within the search area.\*

#### **Conservation Areas**

A Conservation Area is an area considered worthy of preservation or enhancement because of its special architectural or historic interest, "the character or appearance of which it is desirable to preserve or enhance," as required by the Planning (Listed Buildings and Conservation Areas) Act 1990 (Section 69 and 70). There is 1 Conservation Areas within the search area.\*

#### Registered Parks and Gardens

English Heritage holds a Register of Historic Parks and Gardens of Special Historic Interest. These Registered landscapes are graded I, II\* or II, and include private gardens, public parks and other green spaces. They are valued for their design, diversity and historical importance. There are no Registered Parks within the search area.\*

# Registered Battlefields

There are two Registered Battlefields in Worcestershire, The Battle of Evesham and The Battle of Worcester. Unlike Listed Buildings and the Register of Parks and Gardens, Registered Battlefields are not currently graded as a means of ascribing relative significance. There are no Registered Battlefields within the search area.\*

# **Locally Listed Historic Buildings**

Worcester City, Redditch Borough and Wyre Forest District have a Schedule of Buildings of Local Interest in Worcestershire. These are buildings that are not of national importance, and therefore not Listed, but are considered to be of local or regional importance and make a significant contribution to the historic environment character of an area. There are no locally listed buildings within the search area.

<sup>\*</sup> Heritage Assets are designated by English Heritage. It is possible that the HER is out of date. NB. Other statutory designations may apply to your site which the HER does not record, such as Sites of Special Scientific Interest.

# Glossary of commonly used terms

AS: The unique number given to each aerial photograph referenced in the HER.

**Archaeological Event Record:** Records of archaeological work undertaken including when, where, how, by whom, and the resultant information regarding archaeological features, finds, archives and data.

**Cropmarks**: The visible effect of arable crops caused by the presence of below ground historic environment features.

**Geographic Information System (GIS):** a computer-based mapping system designed to allow users to collect, manage and analyse large volumes of spatially referenced data within a singular environment.

**HBSMR** (Historic Buildings, Sites and Monuments Record): The database, linked to our GIS systems, used to collate, manage and distribute archaeological records.

**Heritage Gateway:** An internet service managed by English Heritage allowing for cross-county searches of multiple historic environment datasets. Accessible at <a href="https://www.heritagegateway.org.uk">www.heritagegateway.org.uk</a>.

**Landscape Component:** An area of archaeological interest consisting of multiple component parts. For instance, a Second World War airfield with numerous structural and infrastructural elements.

**Monument:** an archaeological site either showing as visible remains on the ground or a below ground site revealed by, for example, aerial photography or geophysical survey.

**National Planning Policy Framework (NPPF):** Provides a full statement of Government policies for the identification and protection of historic buildings, conservation areas, archaeological remains and other elements of the historic environment.

**Palaeochannels:** ancient silted up river channels, or other watercourses that are often associated with well-preserved organic remains and historic environment features.

**Palaeo-environmental:** Organic remains associated with past landscapes. Such deposits can reveal information about climate, the types of fauna and flora in a landscape and past human activity.

**Ridge and furrow**: large-scale earthworks associated with former medieval and post-medieval open-field communal farming that appear as a distinctive corrugated surface.

**Sharepoint:** A web application allowing for the digitisation and distribution of documentation online at <a href="https://www.worcestershire.gov.uk/archaeology/library">www.worcestershire.gov.uk/archaeology/library</a>.

SWR: The unique source reference number given to each report, document or map etc.

WCC: Worcestershire County Council.

WSM: The unique number given to each monument, building and archaeological event recorded in the

# General periods in the HER

The beginning and end of certain periods is a contentious issue. In the HER, the following dates are used. This is a standard convention across all HERs.

Palaeolithic	-500000BC	to	-10001BC
Mesolithic	-10000BC	to	-4001BC
Neolithic	-4000BC	to	-2351BC
Bronze Age	-2350BC	to	-801BC
Iron Age	-800BC	to	42AD
Romano-British	43AD	to	409AD
Post-roman (Early medieval)	410AD	to	1065AD
Medieval	1066AD	to	1539AD
Post- medieval	1540AD	to	1900AD
Modern	1901AD	to	2050AD

# Worcestershire HER News and Events



# New Home – New Organisation

The new Worcestershire Archive and Archaeology Service was born on the 1st January 2012 when Worcestershire Historic Environment and Archaeology Service and Worcestershire Record Office merged after many years of collaborative working. The Archive and Archaeology Service is based at The Hive providing both previously available and new, exciting opportunities to explore the past within facilities representing a vast improvement on those previously offered.

#### These include:

- All the records of the County's past (12 miles of archive) in one location for the first time;
- Access to the Historic Environment Record (with over 26,000 records) of the County and City and a place to talk to professional archaeologists about your interests;
- A search room for consulting original archives;
- A local studies and archaeology library;
- A conservation laboratory for the repair and preservation of documents;
- A programme of history and archaeology based events and activities for all ages and interests.

www.thehiveworcester.org

# **Worcestershire Archive and Archaeology Service Monument List Report**

Number of records: 48



Report prepared by Worcestershire HER, tel: 01905 765560 or email archaeology@worcestershire.gov.uk. Information is valid for three months from date of production.

1-1/01/201-	Hambor of Tooor do: 40			
Ref	Site Name	Monument Types	Parish	Grid Reference
Building				
WSM04467	Manor House and Aldington Court, Village Street, Aldington	House (17TH CENTURY AD to 21ST CENTURY AD - 1650 AD to 2050 AD)	Aldington	SP 0644 4406
WSM30729	Timber Framed Outbuilding with Cider Press, Aldington.	Cider Press (POST MEDIEVAL to 21ST CENTURY AD - 1540 AD to 2050 AD)	Aldington	SP 0640 4410
		Timber Framed Building (POST MEDIEVAL to 21ST CENTURY AD - 1540 AD to 2050 AD)		
WSM31552	Stuart Cottage, Village Street, Aldington	House (17TH CENTURY AD to 21ST CENTURY AD - 1686 AD to 2050 AD)	Aldington	SP 0642 4396



14/01/2014

Ref	Site Name	Monument Types	Parish	Grid Reference
WSM31664	Oxford, Worcester and Wolverhampton Railway	Railway (19TH CENTURY AD to 21ST CENTURY AD - 1854 AD to 2050 AD)	Aldington, Bretforton, Charlton, Churchill and Blakedown, Clent, Cropthorne, Drakes Broughton and Wadborough, Droitwich Spa, Elmbridge, Elmley Lovett, Evesham, Fladbury, Hagley, Hampton Lovett, Hartlebury, Hill and Moor, Honeybourne, Kidderminster, Martin Hussingtree, North Claines, Norton juxta Kempsey, Offenham, Pershore, Pinvin, Salwarpe, South Littleton, St Peter the Great County, Stoulton, Whittington, Worcester (Non Civil Parish), Wyre Piddle	
WSM37409	Stone Cottage, Village Street, Aldington	House (17TH CENTURY AD to 21ST CENTURY AD - 1686 AD to 2050 AD)	Aldington	SP 0642 4395
WSM38055	Barn to the rear of Manor House, Village Street, Aldington	Barn (17TH CENTURY AD to 21ST CENTURY AD - 1650 AD to 2050 AD)	Aldington	SP 0647 4404
WSM38056	1 and 2 Mill Lane (The Hop Kilns), Aldington	Farmstead (17TH CENTURY AD to 21ST CENTURY AD - 1601 AD to 2050 AD) House (17TH CENTURY AD to 21ST CENTURY AD - 1650 AD to 2050 AD)	Aldington	SP 0646 4407



Ref	Site Name	Monument Types	Parish	Grid Reference
WSM38057	Thatched Cottage, Village Street, Aldington	Timber Framed House (17TH CENTURY AD to 21ST CENTURY AD - 1675 AD to 2050 AD)	Aldington	SP 0641 4399
WSM38058	The Old House, Village Street, Aldington	House (18TH CENTURY AD to 21ST CENTURY AD - 1701 AD to 2050 AD)	Aldington	SP 0642 4398
WSM38509	Corner Cottage and Forge, Main Street,	Forge (Unknown date)	Aldington	SP 0640 4408
	Aldington	House (17TH CENTURY AD to 21ST CENTURY AD - 1650 AD to 2050 AD)		
WSM39824	Farm Buildings, Manor House, Aldington	Stable (18TH CENTURY AD to 21ST CENTURY AD - 1701 AD to 2050 AD)	Aldington	SP 0648 4407
		Cow Shed (19TH CENTURY AD to 21ST CENTURY AD - 1801 AD to 2050 AD)		
WSM45246	Aldington Baptist Chapel, Aldington	House (20TH CENTURY AD to 21ST CENTURY AD - 1970 AD to 2050 AD)	Aldington	SP 0646 4414
		(Former Type) Baptist Chapel (19TH CENTURY AD to 20TH CENTURY AD - 1880 AD to 1970 AD)		
WSM48276	East Range (Millstone Cottage), Aldington Manor, Aldington	House (18TH CENTURY AD to 21ST CENTURY AD - 1754 AD to 2050 AD)		SP 0650 4405
WSM51166	Field Barn south west of Boulton's Farm, Aldington	Outfarm (19TH CENTURY AD to Unknown - 1801 AD)	Aldington	
NSM51725	Totterdown (Parks Farm), Aldington	Farmstead (19TH CENTURY AD to 21ST CENTURY AD - 1801 AD to 2050 AD)	Aldington	
Monument				
VSM02415	Grange, Aldington	Grange (MEDIEVAL - 1066 AD to 1539 AD)	Aldington	SP 0599 4400
VSM02739	Romano-British Occupation, Allotments,	Findspot (ROMAN - 43 AD to 410 AD)	Aldington,	SP 0658 4340
	West of Badsey	Settlement (ROMAN 1ST CENTURY AD to 4TH CENTURY AD - 45 AD to 400 AD)	Badsey, Evesham	
WSM02827	Romano-British Cemetery (Conjectural	Cemetery (ROMAN - 43 AD to 410 AD)	Offenham	SP 0564 4547
	Area), Faulks Mill, Offenham	Site (ROMAN - 43 AD to 410 AD)		
VSM02850	Badsey Mill, Badsey Brook, West of Village, Badesey/Aldington	Watermill (MEDIEVAL - 1066 AD to 1539 AD)	Badsey	SP 0678 4337
VSM03601	Infirmary, Seyne House, Badsey	Hospital (MEDIEVAL - 1066 AD to 1539 AD)	Aldington, Badsey	SP 0687 4352



Site Name	Monument Types	Parish	Grid Reference
Site of Aldington Mill, Badsey Brook,	Watermill (MEDIEVAL - 1066 AD to 1539 AD)	Aldington	SP 0654 4402
Aldington	Watermill (18TH CENTURY AD to 20TH CENTURY AD - 1701 AD to 1963 AD)		
Site of Grange, Aldington, Worcestershire	Grange (MEDIEVAL - 1066 AD to 1539 AD)	Aldington	SP 0648 4405
Village of Aldington	Settlement (MEDIEVAL - 1066 AD to 1539 AD)	Aldington	SP 0639 4407
Site of Offenham Tollhouse, Aldington	Toll House (POST MEDIEVAL - 1540 AD to 1900 AD)	Aldington	SP 0560 4469
Badsey Early Medieval Settlement	Settlement (MEDIEVAL - 1066 AD to 1539 AD)	Aldington, Badsey, Wickhamford	SP 0698 4311
Aldington Early Medieval Settlement	Settlement (MEDIEVAL - 1066 AD to 1539 AD)	Aldington	SP 0641 4406
Parks Farm, Aldington	Farm Building (17TH CENTURY AD to 20TH CENTURY AD - 1601 AD to 1955 AD)	Aldington	SP 0500 4490
Site of Aldington Sidings, Aldington		Aldington	SP 0578 4474
Buried surfaces to north and south of building at Manor Court, Mill Lane, Aldington	Surface (18TH CENTURY AD - 1701 AD? to 1800 AD?)	Aldington	SP 0648 4402
Site of Outfarm north east of Aldington Lodge, Aldington	Outfarm (19TH CENTURY AD to Unknown - 1801 AD)	Aldington	
Outbuildings south of The Manor House and Aldington Court, Aldington	Farmstead (17TH CENTURY AD to 21ST CENTURY AD - 1601 AD to 2050 AD)	Aldington	SP 0647 4401
rish Info			
Unlocated Unstratified Finds from the Parish of Evesham	Event (IRON AGE - 800 BC to 42 AD) Event (ROMAN - 43 AD to 410 AD)	Evesham	SP 0374 4338
	Event (17TH CENTURY AD - 1601 AD to 1700 AD)		
Record for General Aerial Photographs of the Parish of Evesham	Event (MEDIEVAL - 1066 AD to 1539 AD)	Evesham	SP 0374 4338
Unlocated Finds within the Parish of Badsey, Worcestershire	Event (ROMAN 1ST CENTURY AD to PRE CONQUEST - 43 AD to 999 AD)	Badsey	SP 0778 4302
Unlocated and Unstratified Finds from the Parish of Offenham	Event (NEOLITHIC - 4000 BC to 2351 BC)	Offenham	SP 0606 4603
Record for general aerial photographs in the parish of Badsey		Badsey	SP 0778 4302
	Site of Aldington Mill, Badsey Brook, Aldington  Site of Grange, Aldington, Worcestershire Village of Aldington Site of Offenham Tollhouse, Aldington Badsey Early Medieval Settlement  Aldington Early Medieval Settlement  Parks Farm, Aldington  Site of Aldington Sidings, Aldington Buried surfaces to north and south of building at Manor Court, Mill Lane, Aldington  Site of Outfarm north east of Aldington Lodge, Aldington Outbuildings south of The Manor House and Aldington Court, Aldington  rish Info  Unlocated Unstratified Finds from the Parish of Evesham  Unlocated Finds within the Parish of Badsey, Worcestershire  Unlocated and Unstratified Finds from the Parish of Offenham Record for general aerial photographs in	Site of Aldington Mill, Badsey Brook, Aldington  Watermill (MEDIEVAL - 1066 AD to 1539 AD)  Watermill (18TH CENTURY AD to 20TH CENTURY AD - 1701 AD to 1963 AD)  Site of Grange, Aldington, Worcestershire  Village of Aldington  Site of Offenham Tollhouse, Aldington  Badsey Early Medieval Settlement  Aldington Early Medieval Settlement  Parks Farm, Aldington  Site of Aldington Sidings, Aldington  Buried surfaces to north and south of building at Manor Court, Mill Lane, Aldington  Site of Outfarm north east of Aldington  Outbuildings south of The Manor House and Aldington Court, Aldington  Unlocated Unstratified Finds from the Parish of Evesham  Unlocated Finds within the Parish of Badsey, Worcestershire  Watermill (MEDIEVAL - 1066 AD to 1539 AD)  Watermill (MEDIEVAL - 1066 AD to 1539 AD)  Settlement (MEDIEVAL - 1066 AD to 1539 AD)  Event (IRON AGE - 800 BC to 42 AD)  Event (ROMAN - 43 AD to 410 AD)  Event (MEDIEVAL - 1066 AD to 1539 AD)  Event (MEDIEVAL - 1066	Site of Aldington Mill, Badsey Brook, Aldington  Watermill (MEDIEVAL - 1066 AD to 1539 AD)  Watermill (18TH CENTURY AD to 20TH CENTURY AD - 1701 AD to 1963 AD)  Site of Grange, Aldington, Worcestershire  Village of Aldington  Settlement (MEDIEVAL - 1066 AD to 1539 AD)  Aldington  Settlement (MEDIEVAL - 1066 AD to 1539 AD)  Aldington  Settlement (MEDIEVAL - 1066 AD to 1539 AD)  Aldington  Badsey Early Medieval Settlement  Settlement (MEDIEVAL - 1066 AD to 1539 AD)  Aldington  Badsey Early Medieval Settlement  Settlement (MEDIEVAL - 1066 AD to 1539 AD)  Aldington  Aldington Early Medieval Settlement  Settlement (MEDIEVAL - 1066 AD to 1539 AD)  Aldington  Aldington  Aldington  Aldington  Aldington  Aldington  Aldington  Site of Aldington Sidings, Aldington  Buried surfaces to north and south of building at Manor Court, Mill Lane, Aldington  Coutsuiding at Manor Court, Mill Lane, Aldington  Outbuildings south of The Manor House and Aldington Court, Aldington  Outbuildings south of The Manor House and Aldington Court, Aldington  Parish Info  Record for General Aerial Photographs of the Parish of Evesham  Event (ROMAN - 43 AD to 410 AD)  Event (ROMAN - 43 AD to 410 AD)  Event (ROMAN 1ST CENTURY AD to PRE Badsey, Worcestershire  Vent (ROMAN 1ST CENTURY AD to 2351 BC)  Offenham  Record for general aerial photographs in



lef	Site Name	Monument Types	Parish	Grid Reference
VSM36917	General Information for the parish of	Unassigned (Unknown date)	Badsey	SP 0778 4302
	Badsey	Ridge And Furrow (LATE 11TH CENTURY AD to 19TH CENTURY AD - 1066 AD to 1900 AD)		
VSM37177	World War 2 Bombing Incidents in Worcestershire; Parish of Evesham	Bomb Site (World War Two - 1939 AD to 1945 AD)	Evesham	SP 0374 4338
VSM37179	World War 2 Bombing Incidents in Worcestershire; Parish of Aldington	Bomb Site (World War Two - 1939 AD to 1945 AD)	Bredon's Norton	SP 0581 4447
VSM38457	Parish of Badsey, Portable Antiquities Scheme	Event (ROMAN - 43 AD to 410 AD)	Badsey	SP 0778 4302
VSM38494	Parish of Offenham, Portable Antiquities Scheme	Event (IRON AGE - 800 BC to 42 AD) Event (ROMAN - 43 AD to 410 AD)	Offenham	SP 0606 4603
VSM38650	Parish of Evesham, Portable Antiquities Scheme	Event (IRON AGE - 800 BC to 42 AD)  Event (ROMAN - 43 AD to 410 AD)  Event (EARLY MEDIEVAL - 411 AD to 1065 AD)  Event (MEDIEVAL - 1066 AD to 1539 AD)  Event (POST MEDIEVAL - 1540 AD to 1900 AD)	Evesham	SP 0374 4338
/SM39379	General Information for the Parish of Evesham	Event (MEDIEVAL - 1066 AD to 1539 AD) Ridge And Furrow (LATE 11TH CENTURY AD to 19TH CENTURY AD - 1066 AD to 1900 AD) Event (POST MEDIEVAL - 1540 AD to 1900 AD)	Evesham	SP 0374 4338
VSM39809	Parish of Badsey - Photographs of the Parish		Badsey	SP 0778 4302
VSM41584	General Information for Parish of Aldington	Event (MEDIEVAL - 1066 AD to 1539 AD) Ridge And Furrow (LATE 11TH CENTURY AD to 19TH CENTURY AD - 1066 AD to 1900 AD)	Aldington	SP 0581 4447
VSM45972	General information for the Parish of Offenham		Offenham	SP 0606 4603
listoric Pa	rk or Garden			
VSM07676	Deer Park at Shrawnell Park, Aldington	Deer Park (14TH CENTURY AD to 16TH CENTURY AD - 1301 AD to 1600 AD)	Aldington	SP 0499 4490
VSM07677	Evesham Abbey Park. Aldington	Deer Park (MEDIEVAL - 1066 AD to 1539 AD)	Aldington	SP 0506 4478



# Worcestershire Archive and Archaeology Service

# **Monument Full Report**



Report prepared by Worcestershire HER. Tel 01905 765560 or email archaeology@worcestershire.gov.uk. Information valid for three months from date of production.

14/01/2014 Number of records: 48

HER NumberSite NameRecord TypeWSM02415Grange, AldingtonMonument

**Monument Types and Dates** 

GRANGE (MEDIEVAL - 1066 AD to 1539 AD)

Evidence DOCUMENTARY EVIDENCE

# Description

Abbot Roger Zatton (1380-1418) is said to have built a great grange at Aldington, which prob superseded an earlier one built by Abbot Randolph in the early part of the C13 [1].

#### **Sources**

(1) Bibliographic reference: William Page. 1906. A History of the County of SWR2058 Worcestershire. II. Victoria County History. 355

http://www.british-history.ac.uk/catalogue.asp?qid=37

(2) List: 1998-1999. List of Nationally Important Sites. MPP List. SWR7855

#### Location

**National Grid Reference** 

SP 0599 4400 Sheet No. SP04SE

**Administrative Areas** 

Civil Parish Aldington, Wychavon, Worcestershire

**Associated Designations - None Recorded** 

Associated Historic Landscape Character Records - None Recorded

**Related Monuments - None Recorded** 

Finds recorded in associated Event records





Report prepared by Worcestershire HER. Tel 01905 765560 or email archaeology@worcestershire.gov.uk. Information valid for three months from date of production.

HER Number Site Name Record Type

WSM02739 Romano-British Occupation, Allotments, West of Monument

Badsey

#### **Monument Types and Dates**

FINDSPOT (ROMAN - 43 AD to 410 AD)

Evidence DOCUMENTARY EVIDENCE

SETTLEMENT (ROMAN 1ST CENTURY AD to 4TH CENTURY AD - 45 AD to 400 AD)

#### Description

Roman remains were found within the allotments suggesting occupation within the area. This site is marked on the 1955 Ordnance Survey 6 Inch map as 'Roman Remains found', which is also the same as 5th Edition OS map. This was not shown on the 4th Edition OS map dating to 1938.[1][2][3]

#### **Sources**

(1) Map: 1955. Ordnance Survey Sheet SP04SE - 1955. Ordnance Survey SWR3452 1:10560.

(2) Map: Ordnance Survey. 1954-1963. Digital 5th Edition OS Map (Original SWR4425

scale:6" (1:10560)). Landmark Digital.

(3) Map: Ordnance Survey. 2003. Digital 4th Edition OS Map (Original SWR9906

scale:25"(1:2500)). Landmark Digital.

#### Location

#### **National Grid Reference**

SP 0658 4340 Sheet No. SP04SE

#### **Administrative Areas**

Civil Parish Aldington, Wychavon, Worcestershire
Civil Parish Badsey, Wychavon, Worcestershire
Civil Parish Evesham, Wychavon, Worcestershire

#### Associated Designations - None Recorded

#### Associated Historic Landscape Character Records - None Recorded

#### **Related Monuments - None Recorded**

#### Finds recorded in associated Event records

#### **Associated Events/Activities**

Romano-British Pottery, Fox Hill, Badsey (Event - Interpretation. Ref: WSM02728)

Fieldwalking in 2000, West of Badsey Brook, Aldingham (Event - Survey. Ref: WSM30142)

Romano-British Pottery in Aldington to west of Badsey village (Event - Interpretation. Ref: WSM32219)





Report prepared by Worcestershire HER. Tel 01905 765560 or email archaeology@worcestershire.gov.uk. Information valid for three months from date of production.

HER Number Site Name Record Type

WSM02827 Romano-British Cemetery (Conjectural Area), Monument

Faulks Mill, Offenham

#### **Monument Types and Dates**

CEMETERY (ROMAN - 43 AD to 410 AD)

Evidence DOCUMENTARY EVIDENCE

SITE (ROMAN - 43 AD to 410 AD)

Evidence FIND

#### Description

In 1887 20 skeletons were found near Faulk Mill, They were discovered in black earth overlying a bed of gravel that was being worked for road material and in the same earth were found some copper or bronze Roman coins. [1][2]

Newspaper cutting.[3]

Cox site 26, site name - Debden. Surface finds including pottery, 2 complete pots, sherds including Samian. Flue tiles, Coins of Trajan to Constans, Quern fragment. [4]

Site of National Significance - considered for scheduling by English Heritage. [5]

Correspondence provides additional details about burials from Kelley's Directory in 1887 - 20 skeletons found near Faulk Mill, three of them headless, one lying on a slab, together with several Bronze coins.[6]

Tithe map lists two fields called Debden - Upper and Middle. Also two adjacent fields called Debdale. Field suggests this field name comes from 'deep dale' for deep valley.[7][8][9]

Record cards.[10]

#### Sources

(1)	Bibliographic reference: William Page. 1906. A History of the County of	SWR2058
	Worcestershire. II. Victoria County History. p420-421	
	http://www.british-history.ac.uk/catalogue.asp?gid=37	

- (2) Bibliographic reference: Doubleday H Arthur. 1901. A History of the County of SWR2286 Worcestershire, Volume 1. Victoria County History. vol I, p199 http://www.british-history.ac.uk/catalogue.asp?gid=37
- (3) Bibliographic reference: Tomes, R.F.. 1891. The Lost Roman Station. SWR6316
  Berrows Worcester Journal.
- (4\*) Bibliographic reference: Cox, B G. 1967. Romano-British Occupation Sites in SWR2018 the Vale of Evesham. Vale of Evesham Historical Society Vol.1.
- (5) List: 1998-1999. List of Nationally Important Sites. MPP List. SWR7855
- (6\*) Correspondence: Watson, B. 1998. Letter to SMR. SMR File. SWR4986
- (7) Digital archive: Noke, M., Russell, O.. 2010. Combined GIS shapefile for digitised tithe maps and database records in Worcestershire. . Worcestershire Historic Environment Record.





Report prepared by Worcestershire HER. Tel 01905 765560 or email archaeology@worcestershire.gov.uk. Information valid for three months from date of production.

(8) Bibliographic reference: Field J. 1972. English Field Names: A Dictionary. SWR8588 David and Charles. p61

(9) Bibliographic reference: Field, A., 1993. A History of English Field-Names, p47 SWR13393

(10\*) Record card: Roberts, J.P.. 1979. Hereford and Worcester County Museum Primary Record Cards and Archaeological Survey. Hereford and Worcester County Museum.

#### Location

**National Grid Reference** 

SP 0564 4547 Sheet No. SP04NE

**Administrative Areas** 

Civil Parish Offenham, Wychavon, Worcestershire

Associated Designations - None Recorded

Associated Historic Landscape Character Records - None Recorded

Related Monuments - None Recorded

Finds recorded in associated Event records

**Associated Events/Activities** 

Find of Romano-British artefacts, Debden, Offenham (Event - Interpretation. Ref: WSM34735)





Report prepared by Worcestershire HER. Tel 01905 765560 or email archaeology@worcestershire.gov.uk. Information valid for three months from date of production.

HER Number Site Name Record Type

WSM02850 Badsey Mill, Badsey Brook, West of Village, Monument

Badesey/Aldington

**Monument Types and Dates** 

WATERMILL (MEDIEVAL - 1066 AD to 1539 AD)

Evidence DOCUMENTARY EVIDENCE

#### Description

12th Century: mill at Badsey held by Philip the Steward, rent 1 mark pa. 1535: Mills at Badsey & Aldington. 1538-9: Badsey Mill produced 24/- rent pa. 1540 Mills at Badesy & Aldington (latter more valuable). No longer existing.[1]

#### Sources

(1) Bibliographic reference: William Page. 1906. A History of the County of SWR2058 Worcestershire. II. Victoria County History. 356

http://www.british-history.ac.uk/catalogue.asp?gid=37

#### Location

**National Grid Reference** 

SP 0678 4337 Sheet No. SP04SE

**Administrative Areas** 

Civil Parish Badsey, Wychavon, Worcestershire

**Associated Designations - None Recorded** 

Associated Historic Landscape Character Records - None Recorded

**Related Monuments - None Recorded** 

Finds recorded in associated Event records





Report prepared by Worcestershire HER. Tel 01905 765560 or email archaeology@worcestershire.gov.uk. Information valid for three months from date of production.

HER Number Site Name Record Type

WSM03601 Infirmary, Seyne House, Badsey Monument

**Monument Types and Dates** 

HOSPITAL (MEDIEVAL - 1066 AD to 1539 AD)

Evidence DOCUMENTARY EVIDENCE

#### Description

Infirmary for monks of Evesham Abbey in 14th century, granted 1545 to Sir Phil Hoby. [1]

From an early date there appears to have been a house at Badsey for the use of the sick and blooded (minuti) monks of Evesham. In 1328 Abbot Chiriton assigned the lands above referred to as belonging to William the steward with all the tithes of sheaves there to the chamberlain, who, in return, was to render every year for the bettering of the clothers of the brothers £10 of silver. Buildings were to be erected in the garden to accommodate the sick monks, and as often as they or other monks of the monastery who had obtained permission from the prior wished to feed there, they should receive from the cellar and kitchen the corrody belonging to them as fully as at the monastery. (IN Victoria County History Volume II taken from Tindal). [2]

Seyne House is what is now the Manor according to the Badsey website "The Manor House is also called the 'Seyne House' because it was originally a sick house for the monks of Evesham Abbey. In 1545, after the dissolution of the monasteries, Sir Philip Hoby acquired it and rebuilt it as an Elizabethan manor house.". [3]

The extent of the hospital is not clear, if the buildings were 'in the garden' of Seyne House, then presumably they are somewhere within the polygon digitised in the HER, however, the exact location is unknown. The presence of 'Monk's Path' to the north and Synehurst Cresent within the polygonised area suggests that the infirmary was in this general area. [4]

#### **Sources**

(1) Bibliographic reference: William Page. 1906. A History of the County of Worcestershire. II. Victoria County History. 354

<a href="http://www.british-history.ac.uk/catalogue.asp?gid=37">http://www.british-history.ac.uk/catalogue.asp?gid=37</a>

(2) Bibliographic reference: Tindal. William, MA. 1794. History of Evesham. . SWR4762

(3) Internet Site: The Badsey Website Group. Reg Updates. The Badsey Local SWR335 History Website. The Badsey History Society. <a href="http://www.badsey.net/history">http://www.badsey.net/history</a>

(4) Personal Comment: Emma Hancox. 2006. Personal Comment on editing the SWR10185 record, 2006. Historic Environment and Archaeology Service.

# **Associated resources**

#### Location

## **National Grid Reference**

SP 0687 4352 Sheet No. SP04SE

#### **Administrative Areas**

Civil Parish Aldington, Wychavon, Worcestershire
Civil Parish Badsey, Wychavon, Worcestershire

#### Associated Designations - None Recorded

Associated Historic Landscape Character Records - None Recorded

#### **Related Monuments - None Recorded**





Report prepared by Worcestershire HER. Tel 01905 765560 or email archaeology@worcestershire.gov.uk. Information valid for three months from date of production.

Finds recorded in associated Event records

#### WSM04467 **HER Number**



Report prepared by Worcestershire HER. Tel 01905 765560 or email archaeology@worcestershire.gov.uk. Information valid for three months from date of production.

**HER Number** Site Name **Record Type** 

Manor House and Aldington Court, Village Street, WSM04467 Building

Aldington

#### **Monument Types and Dates**

HOUSE (17TH CENTURY AD to 21ST CENTURY AD - 1650 AD to 2050 AD)

Evidence **EXTANT BUILDING** 

Main building

material

**ASHLAR** 

Main building **RUBBLE** 

material

Main building

SLATE

material

**STUCCO** Main building

material

#### Description

Two houses. Probably 17th century, remodelled early 19th century. Ashlar and stucco on stone, with hipped slate roofs. Aldington Court attached to north side of the Manor House. The Manor House: in a Greco-Cubic style. U-plan, with stacks on side walls. West front: two storeys, 2 + 1 + 2 windows, wings have plain pilasters; 16-pane sash to centre, others are glazing bar sashes. The entrance has a portico filling the recess, with Doric columns, parapet and ball finial; overlight over a fourpanel door flanked by two fixed case- ments. Aldington Court: lobby-entrance against central stack. Two storeys, boarded eaves; three windows: glazing bar sashes. To left on ground floor, a 4-light casement in moulded wooden frame, a 16-pane sash to the right; porch has a gabled treated as an open pediment, with plain pilasters below; plain fanlight over 20th century panelled door. Stonework exposed on left-hand (north) return front. Aldington Court seems to have become the service wing of the Manor House after the latter was built. [1]

Fine ashlar faced Manor House of about 1830. The lower stuccoed Manor Court adjoining was presumably the earlier Manor House downgraded to a service wing for its successor. [2]

Buildings shown on Aldington Inclosure map (1808).[3]

The Manor House and Aldington Court, Aldington. Partially extant 17th century listed farmstead with unconverted buildings. Loose courtyard with L-plan range plus detached buildings to the third side of the yard. Additional, prominent detached elements to the main plan, including a smaller secondary yard. The farmhouse is attached to the agricultural range. There has been a partial loss (less than 50%) of traditional buildings. Located within or in association to a village. Large modern sheds are located to the side of the site. [4][5]

West Midlands Farmsteads and Landscapes Project Regional Statement. [6]

Worcestershire Farmsteads Guidance: Part 1 Farmsteads Assessment Framework and Part 2 Worcestershire Farmsteads Character Statement [7][8]

Farmhouse: 17th century. Ashlar and stucco on stone, slate roof. Working building(s): 17th century. Coursed rubble, tile roof. Aldington Court appears to have become the service wing of the Manor House when the latter was constructed. Remodelled in the 19th century [9]

#### Sources

- Digital archive: English Heritage. 2000. Images of England. English Heritage SWR9341 website of Listed buildings. English Heritage. 104 http://www.imagesofengland.org.uk
- (2)Bibliographic reference: Brooks, A, and Pevsner, N. 2007. The Buildings of SWR5489 England: Worcestershire. Yale University Press.

#### WSM04467 **HER Number**



Report prepared by Worcestershire HER. Tel 01905 765560 or email archaeology@worcestershire.gov.uk. Information valid for three months from date of production.

(3)	Digital archive: Noke, M. Crowther, S 2005 onwards. Combined GIS
	shapefile for digitised inclosure maps and database records in
	Worcestershire Worcestershire Historic Environment and Archaeology
	Service.

SWR20311

(4) Digital archive: Gough, E. 2006. Worcestershire Historic Farmsteads and Landscapes Project - GIS Layer. Worcestershire Historic Environment and Archaeolog.

SWR9231

(5)Bibliographic reference: Hathaway, E, Lake, J and A, Mindykowski. 2012. Worcestershire Historic Farmsteads Characterisation Project (The West Midlands Farmsteads and Landscapes Project).

SWR22519

Bibliographic reference: Lake, J and B, Edwards. 2010. West Midlands (6) Farmsteads and Landscapes Project Regional Statement.

SWR22520

Bibliographic reference: Lake, J., Hathaway, E., Mindykowski, A and Robson (7) Glyde, S. 2014. Worcestershire Farmsteads Guidance: Part 1 Farmsteads Assessment Framework.

SWR22523

(8) Bibliographic reference: Lake, J, Mindykowski, A and Robson Glyde, S. 2014. SWR22524 Worcestershire Farmsteads Guidance: Part 2 Worcestershire Farmsteads Character Statement.

(9)Personal Comment: Hathaway, E. 2007 - 2013. Worcestershire Historic Farmsteads and Landscapes Project - Personal Comments.

SWR22517

# Location

**National Grid Reference** 

SP 0644 4406 Sheet No. SP04SE

**Administrative Areas** 

Civil Parish Aldington, Wychavon, Worcestershire

**Associated Designations** 

Listed Building (II) - 1350006 THE MANOR HOUSE AND ALDINGTON Active **DWR948** 

COURT

Associated Historic Landscape Character Records - None Recorded

**Related Monuments - None Recorded** 

Finds recorded in associated Event records





Report prepared by Worcestershire HER. Tel 01905 765560 or email archaeology@worcestershire.gov.uk. Information valid for three months from date of production.

HER Number Site Name Record Type

WSM07211 Site of Aldington Mill, Badsey Brook, Aldington Monument

**Monument Types and Dates** 

WATERMILL (MEDIEVAL - 1066 AD to 1539 AD)

Evidence DOCUMENTARY EVIDENCE

WATERMILL (18TH CENTURY AD to 20TH CENTURY AD - 1701 AD to 1963 AD)

Evidence CARTOGRAPHIC EVIDENCE Evidence DOCUMENTARY EVIDENCE

#### Description

Mill mentioned in the Domesday Survey. Ralph, Abbot of Evesham (1214-29) bought it and gave it to the Almonry. Mills in existence at Badsey and Aldington in 1535 and 1540; latter mill more valuable, returning a rent of 30s 4d in 1538-39. Mill stated to be still in existence, 1906. [1]

18th century building, rubble and stone quoins, tile roof, with addition dated 1882. Previously listed Grade III. [2]

Remaining buildings still visible on OS map, 1954-63. [3]

No mill buildings shown on 1808 Aldington Inclosure map and mill pond created by damming Badsey Brook not present. [4]

#### **Sources**

(1) Bibliographic reference: William Page. 1906. A History of the County of Worcestershire. II. Victoria County History. 3563

http://www.british-history.ac.uk/catalogue.asp?qid=37

(2) List: Evesham RD. DoE. SWR5586

(3) Map: Ordnance Survey. 1954-1963. Digital 5th Edition OS Map (Original SWR4425 scale:6" (1:10560)). Landmark Digital.

(4) Digital archive: Noke, M. Crowther, S.. 2005 onwards. Combined GIS shapefile for digitised inclosure maps and database records in Worcestershire.. Worcestershire Historic Environment and Archaeology Service.

SWR20311

### Location

# **National Grid Reference**

SP 0654 4402 Sheet No. SP04SE

**Administrative Areas** 

Civil Parish Aldington, Wychavon, Worcestershire

Associated Designations - None Recorded

Associated Historic Landscape Character Records - None Recorded

**Related Monuments - None Recorded** 

Finds recorded in associated Event records





Report prepared by Worcestershire HER. Tel 01905 765560 or email archaeology@worcestershire.gov.uk. Information valid for three months from date of production.



Report prepared by Worcestershire HER. Tel 01905 765560 or email archaeology@worcestershire.gov.uk. Information valid for three months from date of production.

HER Number Site Name Record Type

**WSM07675** Site of Grange, Aldington, Worcestershire Monument

**Monument Types and Dates** 

GRANGE (MEDIEVAL - 1066 AD to 1539 AD)

Evidence DOCUMENTARY EVIDENCE

#### Description

Abbot Roger Zatton (1380-1418) of Evesham is said to have built a great grange here, probably superseding an earlier one built by Abbot Randolph in the early 13th century. No remains extant. [1]

#### Sources

(1) Bibliographic reference: William Page. 1906. A History of the County of SWR2058 Worcestershire. II. Victoria County History. 255

http://www.british-history.ac.uk/catalogue.asp?gid=37

Location

**National Grid Reference** 

SP 0648 4405 Sheet No. SP04SE

**Administrative Areas** 

Civil Parish Aldington, Wychavon, Worcestershire

Associated Designations - None Recorded

Associated Historic Landscape Character Records - None Recorded

**Related Monuments - None Recorded** 

Finds recorded in associated Event records





Report prepared by Worcestershire HER. Tel 01905 765560 or email archaeology@worcestershire.gov.uk. Information valid for three months from date of production.

HER Number Site Name Record Type

WSM07676 Deer Park at Shrawnell Park, Aldington Historic Park or Garden

**Monument Types and Dates** 

DEER PARK (14TH CENTURY AD to 16TH CENTURY AD - 1301 AD to 1600 AD)

Evidence DOCUMENTARY EVIDENCE

#### Description

The Victoria County History notes that the deer park was said to have been first enclosed by William Cheriton, Abbot of Evesham from 1317 to 1344 and planted with oak, ash, and other trees. Possibly intended for the recreation of sick monks in the infirmary he founded there. In 1542 it was granted to Sir Philip Hoby and there is reference to a park lodge in 1544. The park seems to have lain along the banks of the Faulk Mill Brook, and to have represented by a Farm called The Parks ... near the Avon. Assumed that Shrawnell Park is distinct from park documented in the 12th century. [1][2]

#### Sources

(1) Record card: Not known. Undated. SMR card. WHEAS. SWR1173

(1) Bibliographic reference: William Page. 1906. A History of the County of Worcestershire. II. Victoria County History. 356

<a href="http://www.british-history.ac.uk/catalogue.asp?gid=37">http://www.british-history.ac.uk/catalogue.asp?gid=37</a>

(2) Bibliographic reference: Lockett, Richard. 1997. A Survey of Historic Parks & SWR7820 Gardens in Worcestershire. Hereford and Worcester Gardens Trust.

#### Location

**National Grid Reference** 

SP 0499 4490 Sheet No. SP04SW

**Administrative Areas** 

Civil Parish Aldington, Wychavon, Worcestershire

Associated Designations - None Recorded

Associated Historic Landscape Character Records - None Recorded

Related Monuments - None Recorded

Finds recorded in associated Event records





Report prepared by Worcestershire HER. Tel 01905 765560 or email archaeology@worcestershire.gov.uk. Information valid for three months from date of production.

HER Number Site Name Record Type

WSM07677 Evesham Abbey Park. Aldington Historic Park or Garden

**Monument Types and Dates** 

DEER PARK (MEDIEVAL - 1066 AD to 1539 AD)

Evidence DOCUMENTARY EVIDENCE

#### Description

Deer park of Evesham Abbey, enclosed by Abbot Adam in 1160. This park is assumed to be distinct from Shrawnell park, said to have been enclosed c.1330 by Abbot William of Cheriton, a park situated well to the north of the town around Parks Farm (or The Parks), on the east side of the Avon. [1]

#### **Sources**

(1) Record card: Not known. Undated. SMR card. WHEAS. SWR1173

(1) Bibliographic reference: Lockett, Richard. 1997. A Survey of Historic Parks & SWR7820 Gardens in Worcestershire. Hereford and Worcester Gardens Trust.

#### Location

**National Grid Reference** 

SP 0506 4478 Sheet No. SP04SE

**Administrative Areas** 

Civil Parish Aldington, Wychavon, Worcestershire

Associated Designations - None Recorded

Associated Historic Landscape Character Records - None Recorded

**Related Monuments - None Recorded** 

Finds recorded in associated Event records





Report prepared by Worcestershire HER. Tel 01905 765560 or email archaeology@worcestershire.gov.uk. Information valid for three months from date of production.

HER Number Site Name Record Type

WSM17326 Village of Aldington Monument

**Monument Types and Dates** 

SETTLEMENT (MEDIEVAL - 1066 AD to 1539 AD)
Evidence DOCUMENTARY EVIDENCE

#### Description

One 'mansa' here was included in the grant made to the abbey of Evesham by Kenrad and Offa c. 709. Occurs in Domesday Book as a berewick of the adjoining manor of Offenham. Became separated by the C12 when connected with Bretforton. In 1291 joined to Badsey. Grange of Evesham at Aldington. Full manorial history. (1)

#### Sources

(1) Bibliographic reference: William Page. 1906. A History of the County of Worcestershire. II. Victoria County History. 355-6

http://www.british-history.ac.uk/catalogue.asp?gid=37

#### Location

**National Grid Reference** 

SP 0639 4407 Sheet No. SP04SE

**Administrative Areas** 

Civil Parish Aldington, Wychavon, Worcestershire

Associated Designations - None Recorded

Associated Historic Landscape Character Records - None Recorded

**Related Monuments - None Recorded** 

Finds recorded in associated Event records





Report prepared by Worcestershire HER. Tel 01905 765560 or email archaeology@worcestershire.gov.uk. Information valid for three months from date of production.

HER Number Site Name Record Type

WSM21048 Unlocated Unstratified Finds from the Parish of General Parish Info

Evesham

#### **Monument Types and Dates**

EVENT (IRON AGE - 800 BC to 42 AD)

Evidence FIND

EVENT (ROMAN - 43 AD to 410 AD)

Evidence UNSTRATIFIED FIND

EVENT (17TH CENTURY AD - 1601 AD to 1700 AD)

Evidence UNSTRATIFIED FIND

#### Description

Finds of flint leaf shaped arrowhead, William III half penny 1700; Charles I Rose Farthing 1635 - 1644; Tewkesbury, Gloucester, token of Samuel Jeenes. [1]

Unlocated find submitted by Four Parishes Archaeology group. Small limestone cube thought to have been found in vegetable garden at Hazloe Lane, Evesham. Probably a medieval chess piece (bishop or pawn). Usually wood or bone, a stone counter is unusual. [2]

Group of Roman pottery recovered from excavation of a "reservoir site" in Evesham. Located as part of an on-going WHEAS project P2898. [3]

Hand collected assemblage by P.H.Roe. All 14 sherds were Roman with little abrasion, some being Samian ware. There were 6 sherds of Fabric 12, 2 sherds of Fabric 14, 1 sherd of Fabric 22, and 5 sherds of Fabric 43. [4]

Romano-British pottery - possibly from an Iron-Age site found said to have been found near Knowle Hill. Record card contains pencil written note but no other information. Entry has been made but source of, and nature of, material not known. [5]

A find of a heavily clipped siliqua (rather than a half siliqua) of an emporer of the later 4th century. Reverse: Roma seated left holding Victory on globe and reversed spear. Some of the various mints are shown with a relatively small head. Fine but for clipping. Found at Greenhill, Evesham. [6]

Gold Dobunnic coin of Bodvoc. Location given as SP0343. Found before 1960. Two silver Dobunnic coins. Location given as SP0343. Found in 1938. Silver Dobunnic coin. Location given as SP0343. Found in 1898.[7]

#### **Sources**

(1*)	Record card: Booth, P. 1986. Warwickshire Museum Enquiry form.	SWR2015
	Warwickshire Museum Service.	

- (2\*) Record card: Not Known. 2002. Finds Enquiry Form 10/02. WCCAS Ref SWR979 10/02.
- (3) Personal Comment: Jacobs, A. 2006. Location and identification of finds as SWR10270 part of "Unlocking the past: collections and HER enhancement" project funded by ASLF. WHEAS.
- (4) Bibliographic reference: Jacobs, Alan. 2006. Finds from Unlocated Site at SWR3774 Evesham.. WHEAS.
- (5) Personal Comment: Taylor, Neville. Various. Comments on Setting Up or Amending Record. WHEAS.



Report prepared by Worcestershire HER. Tel 01905 765560 or email archaeology@worcestershire.gov.uk. Information valid for three months from date of production.

- (6\*) Record card: Seaby, W A. 1990. Warwickshire Museum Identification Service: SWR6187 Receipt 2158. Warwickshire Museum.
- (7\*) Bibliographic reference: de Jersey, Philip. 1994. Gazeteer of Find Spots of SWR351 Dobunnic Coins. Oxford University Committee for Archaeology.

#### Location

#### **National Grid Reference**

SP 0374 4338 Sheet No. SP04SW

# **Administrative Areas**

Civil Parish Evesham, Wychavon, Worcestershire

# **Associated Designations - None Recorded**

#### Associated Historic Landscape Character Records - None Recorded

#### **Related Monuments - None Recorded**

#### **Associated Finds**

FWR53	COIN (1) (4TH CENTURY AD - 350 AD to 400 AD)	COPPER ALLOY
FWR10003	Pottery (>10) (ROMAN - 43 AD to 410 AD)	CLAY
FWR11657	COIN (1) (IRON AGE - 800 BC to 42 AD)	GOLD
FWR11665	COIN (3) (IRON AGE - 800 BC to 42 AD)	SILVER





Report prepared by Worcestershire HER. Tel 01905 765560 or email archaeology@worcestershire.gov.uk. Information valid for three months from date of production.

HER Number Site Name Record Type

WSM23741 Site of Offenham Tollhouse, Aldington Monument

**Monument Types and Dates** 

TOLL HOUSE (POST MEDIEVAL - 1540 AD to 1900 AD)

Evidence BUILDING

# Description

Surviving building, originally tollhouse. [1]

#### Sources

(1\*) Bibliographic reference: Gwilliam, H W. Undated. Coach Travel and Turnpike SWR1410 Roads in Worcestershire.

#### Location

**National Grid Reference** 

SP 0560 4469 Sheet No. SP04SE

**Administrative Areas** 

Civil Parish Aldington, Wychavon, Worcestershire

Associated Designations - None Recorded

Associated Historic Landscape Character Records - None Recorded

**Related Monuments - None Recorded** 

Finds recorded in associated Event records





Report prepared by Worcestershire HER. Tel 01905 765560 or email archaeology@worcestershire.gov.uk. Information valid for three months from date of production.

HER Number Site Name Record Type

WSM24404 Badsey Early Medieval Settlement Monument

**Monument Types and Dates** 

SETTLEMENT (MEDIEVAL - 1066 AD to 1539 AD)
Evidence DOCUMENTARY EVIDENCE

#### Description

Badsey mentioned in Domesday Book. [1]

Location and extent of early settlement unclear, conjectured from the 1812 Enclosure map. [2]

#### Sources

(1) Bibliographic reference: Thorn, F; Thorn, C. 1982. Domesday Book: SWR1107 Worcestershire. Domesday.

(2) Map: Guyatt, David. 1999. Transcription of Badsey Inclosure Map of 1812. SWR1447 Worcestershire Record Office.

#### Location

#### **National Grid Reference**

SP 0698 4311 Sheet No. SP04SE

#### **Administrative Areas**

Civil Parish Aldington, Wychavon, Worcestershire
Civil Parish Badsey, Wychavon, Worcestershire
Civil Parish Wickhamford, Wychavon, Worcestershire

#### **Associated Designations - None Recorded**

**Associated Historic Landscape Character Records - None Recorded** 

#### Related Monuments - None Recorded

#### Finds recorded in associated Event records





Report prepared by Worcestershire HER. Tel 01905 765560 or email archaeology@worcestershire.gov.uk. Information valid for three months from date of production.

HER Number Site Name Record Type

WSM24405 Aldington Early Medieval Settlement Monument

**Monument Types and Dates** 

SETTLEMENT (MEDIEVAL - 1066 AD to 1539 AD)

Evidence DOCUMENTARY EVIDENCE

**Description** 

Aldington mentioned in Domesday Book. [1]

**Sources** 

(1) Bibliographic reference: Thorn, F; Thorn, C. 1982. Domesday Book: SWR1107

Worcestershire. Domesday.

Location

**National Grid Reference** 

SP 0641 4406 Sheet No. SP04SE

**Administrative Areas** 

Civil Parish Aldington, Wychavon, Worcestershire

Associated Designations - None Recorded

Associated Historic Landscape Character Records - None Recorded

**Related Monuments - None Recorded** 

Finds recorded in associated Event records



Report prepared by Worcestershire HER. Tel 01905 765560 or email archaeology@worcestershire.gov.uk. Information valid for three months from date of production.

HER Number Site Name Record Type

WSM24966 Parks Farm, Aldington Monument

**Monument Types and Dates** 

FARM BUILDING (17TH CENTURY AD to 20TH CENTURY AD - 1601 AD to 1955 AD)

Evidence BUILDING

Description

Parks Farm noted on SMR map. [1]

Farmhouse now part of Riverside Hotel.[2]

Sources

(1) Map: SMR overlay SP04SE. SMR overlay. SWR3530

(2) Personal Comment: Williams, D., 2010. Personal Comment when SWR13768

updating/creating record.

Location

**National Grid Reference** 

SP 0500 4490 Sheet No. SP04SE

**Administrative Areas** 

Civil Parish Aldington, Wychavon, Worcestershire

**Associated Designations - None Recorded** 

Associated Historic Landscape Character Records - None Recorded

**Related Monuments - None Recorded** 

Finds recorded in associated Event records

#### WSM30729 **HER Number**



Report prepared by Worcestershire HER. Tel 01905 765560 or email archaeology@worcestershire.gov.uk. Information valid for three months from date of production.

**HER Number** Site Name **Record Type** 

WSM30729 Timber Framed Outbuilding with Cider Press, Building

Aldington.

## **Monument Types and Dates**

CIDER PRESS (POST MEDIEVAL to 21ST CENTURY AD - 1540 AD to 2050 AD)

Evidence **STRUCTURE** 

Main building

**DAUB** 

material

Main building LIAS

material

**TIMBER** Main building

material

Main building **WATTLE** 

material

TIMBER FRAMED BUILDING (POST MEDIEVAL to 21ST CENTURY AD - 1540 AD to 2050 AD)

**EXTANT BUILDING** Evidence

Main building

**BLUE LIAS** 

material

Main building **DAUB** 

material

Main building **TIMBER** 

material

Main building WATTLE

material

#### Description

A two and a half bay square framed building on lias plinth. Wattle and daub infill panels. Internal cider press and stone trough. Proposed for conversion 2002. [1]

#### Sources

Personal Comment: Glyde, Mike. 2002. Information Gained from Planning (1)SWR9103 Application. WHEAS Planning Archaeologist.

## Location

**National Grid Reference** 

SP 0640 4410 Sheet No. SP04SE

**Administrative Areas** 

Civil Parish Aldington, Wychavon, Worcestershire

Associated Designations - None Recorded

Associated Historic Landscape Character Records - None Recorded

**Related Monuments - None Recorded** 

Finds recorded in associated Event records

Associated Events/Activities





Report prepared by Worcestershire HER. Tel 01905 765560 or email archaeology@worcestershire.gov.uk. Information valid for three months from date of production.

Site visit in 2002 to cider press in Aldington (Event - Survey. Ref: WSM39482)

Archaeological Recording in 2003, The Cider Mill, Aldington (Event - Survey. Ref: WSM32297)

#### WSM31552 **HER Number**



Report prepared by Worcestershire HER. Tel 01905 765560 or email archaeology@worcestershire.gov.uk. Information valid for three months from date of production.

**HER Number** Site Name **Record Type** 

WSM31552 Stuart Cottage, Village Street, Aldington Building

**Monument Types and Dates** 

HOUSE (17TH CENTURY AD to 21ST CENTURY AD - 1686 AD to 2050 AD)

**EXTANT BUILDING** Evidence

Main building

LIMESTONE

material

Main building

material

TII F

## Description

Stuart Cottage and Stone Cottage (formerly listed as Cottage occupied by Mrs Reeves). Two houses. (see WSM37409 for Stone Cottage). 1686, extended 18th century, with some mid-20th century alterations. Coursed rubble with machine tile roof. L-plan with stack at junction, limb to south is 18th century, Stone Cottage; the limb to the east is 17th century, Stuart Cottage. One storey with attic lit by two gabled dormers to left and a 3-light stone mullioned window with square label to right-hand gable. The date 1686 is cut into the lintel of this window. Ground floor: two casements to left, another 3-light stone mullioned window to right; entrance to left, roughly central under a timber lintel, entrance to other house in right-hand wall. [1]

Made from local stone. [2]

## **Sources**

Digital archive: English Heritage. 2000. Images of England. English Heritage (1)SWR9341 website of Listed buildings. English Heritage. http://www.imagesofengland.org.uk

Estate Agents Details: S Robson-Glyde. House particulars. Blinkhorn. (2\*)SWR9175

## Location

**National Grid Reference** 

SP 0642 4396 Sheet No. SP04SE

**Administrative Areas** 

Civil Parish Aldington, Wychavon, Worcestershire

**Associated Designations** 

Listed Building (II) - 1081598 STONE COTTAGE AND STUART Active **DWR3678** 

COTTAGE

Associated Historic Landscape Character Records - None Recorded

Related Monuments - None Recorded

Finds recorded in associated Event records





Report prepared by Worcestershire HER. Tel 01905 765560 or email archaeology@worcestershire.gov.uk. Information valid for three months from date of production.

HER Number Site Name Record Type

WSM31664 Oxford, Worcester and Wolverhampton Railway Building

**Monument Types and Dates** 

RAILWAY (19TH CENTURY AD to 21ST CENTURY AD - 1854 AD to 2050 AD)

Evidence DOCUMENTARY EVIDENCE

Evidence EXTANT BUILDING

## **Description**

Between 1845 when the Oxford Worcester and Wolverhampton Railway was sanctioned by parliament to build the line, and 1854 when it was completed, the company were bedevilled by a chronic lack of working capital and the battle over the gauges. Most railways were built to a gauge of 1.453 metres but the Great Western Railway was built to the broad gauge standard of 2.134 metres. In 1844 a branch from Didcot ended at a temporary station at Oxford just south of the present station. It was intended as the first stage of a broad-gauge expansion into the Midlands and a starting point to Wolverhampton via Worcester. Worcester though, had begun to feel the benefits of rail travel when the Birmingham and Gloucester Railway provided a station at Spetchley some four miles east of the town in 1840. Every train was met by a coach. The Act for the broad-gauge Oxford Worcester and Wolverhampton Railway was passed on 24/06/1845 and it was chosen in preference to the proposed standard-gauge London and Birmingham line to Worcester and Wolverhampton. By 1847 construction had started but working captal was always in short supply and men were laid off. There followed years of political intrigue and threats of litigation but in 1850 the first section of the line opened when the Midland Railway, who were keen to serve Worcester, opened a standard-gauge link between Abbotswood Junction and Worcester (Shrub Hill). Services began on 05/10/1850. On 18/02/1852 the line between Worcester (Shrub Hill) and Droitwich opened with new stations at Fernhill Heath, Droitwich and Stoke Works. Between Norton Junction and Eesham the line was now double-track. Trains were operated by the Midland Railway. On 04/06/1853 the line between Oxford and Evesham opened and in the same year running powers were granted to the GWR. On 18/03/1854 the line between Evesham and Honeybourne was closed as, contrary to the terms of the Act, it had been built to standard gauge. It re-opened on 20/03/1855 after a broad-gauge rail had been laid and the line doubled as far as Campden. On 14/06/1860 the Oxford Worcester and Wolverhampton Railway amalgamated with the Worcester and Hereford, and the Newport, Abergavenny and Hereford Railways to form the West Midland Railway with effect from 01/07/1860. Through services from Wolverhampton to Paddington via Worcester commenced on 01/10/1861. On 01/08/1863 the West Midlands Railway was absorbed by the GWR. [1]

The first stretch to open was in 1850 and it ran from a temporary terminus in Worcester to Abbotswood Junction The line between Worcester and Evesham opened in 1852 and from Evesham to Wolvercote Junction (Oxford) in 1853. The line from Worcester to Droitwich Spa and the spur to Stoke Works opened in 1852, Droitwich to Stourbridge also opened a few months later in the same year. [2]

Aerial photographs - [6]-[25]

Vertical aerial photograph showing Kidderminster, west of Greenhill and Comberton, CHURCHHILL AND BLAKEDOWN.

Vertical aerial photograph showing Hindlip and surrounding areas, HINDLIP.

Vertical aerial photograph showing Stakenbridge, CHURCHILL AND BLAKELEY.

Vertical aerial photographs showing West Hagley and surrounding area, CHURCHILL AND BLAKELEY / HAGLEY.

Includes the Lickey Incline railway cutting known for its notoriety due to locomotive problems it caused.[8]

Newspaper article and photograph regarding the Lickey Incline.[9]

Defence of Britain site report form documenting the location of an identified vulnerable point at the Avon Railway Bridge during the Second World War. This position was an 'all night guard'.[10]

## Sources

- (1) Bibliographic reference: Boynton, John. 2002. The Oxford, Worcester, and SWR19 Wolverhampton Railway. Mid England Books.
- (2) Bibliographic reference: Smith, Andrew. 2005. Worcestershire Stations and SWR23 Lines. Malvern Industrial Archaeology Circle.



Report prepared by Worcestershire HER. Tel 01905 765560 or email archaeology@worcestershire.gov.uk. Information valid for three months from date of production.

(3)	Unpublished document: Radford, J. pre 2000. Brief notes on the Lickey Bankers. SMR File.	SWR1214
(4*)	Newspaper cutting: Unknown. 1990. All aboard for a whiff of nostalgia. Worcester Evening News.	SWR13062
(5*)	Record card: Wilks, M. 2008. Defence of Britain: Vulnerable Point, Railway Bridge over the River Avon, Evesham. Defence of Worcestershire Project.	SWR21119
(6)	Aerial Photograph: Aerofilms Ltd. 1985. Oblique photograph of railway line, CHawson, Droitwich. Worcestershire Archaeological Service.	SWR16181 AS764
(7)	Aerial Photograph: Cartographical Services (Southampton) Ltd. 1975. Vertical aerial photograph showing Kidderminster to W of Greenhill and Comberton, CHURCHHILL AND BLAKEDOWN.	SWR15445 AS2312
(8)	Aerial Photograph: Cartographical Services (Southampton) Ltd. 1975. Vertical aerial photograph showing Hindlip and surrounding areas, HINDLIP	SWR15483 AS2347
(9)	Aerial Photograph: Cartographical Services (Southampton) Ltd 1980. Vertical aerial photograph showing Stakenbridge, CHURCHILL AND BLAKELEY	SWR15491 AS2354
(10)	Aerial Photograph: Topographical International. 1976. Vertical aerial photograph showing area W of West Hagley, CHURCHILL AND BLAKELEY / HAGLEY	SWR15493 AS2356
(11)	Aerial Photograph: Topographical International. 1976. Vertical aerial photograph showing area W of West Hagley, CHURCHILL AND BLAKELEY / HAGLEY	SWR15494 AS2357
(12)	Aerial Photograph: Topographical International. 1976. Vertical aerial photograph showing the western extent of West Hagley, HAGLEY	SWR15495 AS2358
(13)	Aerial Photograph: Topographical International. 1976. Vertical aerial photograph showing the western extent of West Hagley, HAGLEY	SWR15496 AS2359
(14)	Aerial Photograph: Cartographical Services (Southampton) Ltd. 1980. Vertical aerial photograph showing West Hagley, HAGLEY/CLENT	SWR15522 AS2382
(15)	Aerial Photograph: Cartographical Services (Southampton) Ltd. 1980. Vertical aerial photograph showing West Hagley, HAGLEY/CLENT	SWR15523 AS2383
(16)	Aerial Photograph: Aerofilms Ltd. 1985. Obilque photograph of canal and railway, Chawson, Droitwich. Worcestershire Archaeological Service.	SWR16180 AS763



Report prepared by Worcestershire HER. Tel 01905 765560 or email archaeology@worcestershire.gov.uk. Information valid for three months from date of production.

(17)	Aerial Photograph: Aerofilms Ltd. 1985. Oblique photograph of the Vines Park area of Droitwich, including the railway. Worcestershire Archaeological Service.	SWR16206 AS787
(18)	Aerial Photograph: Aerofilms Ltd. 1985. Oblique photograph of the Oxford to Birmingham Railway, Droitwich. Worcestershire Archaeological Service.	SWR16207 AS788
(19)	Aerial Photograph: Aerofilms Ltd. 1985. Oblique photograph of the Vines park area, Droitwich. Worcestershire Archaeological Service.	SWR16208 AS789
(20)	Aerial Photograph: Aerofilms Ltd. 1985. Oblique photograph of the Vines Park area, Droitwich. Worcestershire Archaeological Service.	SWR16210 AS790
(21)	Aerial Photograph: Aerofilms Ltd. 1985. Oblique photograph of the Oxford to Birmingham Railway, Droitwich. Worcestershire Archaeological Service.	SWR16211 AS791
(22)	Aerial Photograph: Aerofilms Ltd. 1985. Oblique photograph of the Oxford to Birmingham Railway, Droitwich. Worcestershire Archaeological Service.	SWR16212 AS792
(23)	Aerial Photograph: Aerofilms Ltd. 1985. Oblique photograph of the Oxford to Birmingham Railway, Droitwich. Worcestershire Archaeological Service.	SWR16213 AS793
(24)	Aerial Photograph: Aerofilms Ltd. 1985. Oblique photograph of the Oxford to Birmingham Railway, Droitwich. Worcestershire Archaeological Service.	SWR16214 AS794
(25)	Aerial Photograph: Aerofilms Ltd. 1985. Obligue photograph of canal and railway, Chawson, Droitwich. Worcestershire Archaeological Service.	SWR16179 AS762
(26)	Aerial Photograph: Cartographical Services (Southampton) Ltd. 1980. Vertical aerial photograph of the Oxford, Worcester and Wolverhampton Railway, West Hagley	SWR22147 AS2811

## Location

# **National Grid Reference**

SO 9264 6123 Sheet No. SO96SW

## **Administrative Areas**

Civil Parish	Aldington, Wychavon, Worcestershire
Civil Parish	Bretforton, Wychavon, Worcestershire
Civil Parish	Charlton, Wychavon, Worcestershire

Civil Parish Churchill and Blakedown, Wyre Forest, Worcestershire

Civil Parish Clent, Bromsgrove, Worcestershire
Civil Parish Cropthorne, Wychavon, Worcestershire

Civil Parish Drakes Broughton and Wadborough, Wychavon, Worcestershire

Civil Parish Droitwich Spa, Wychavon, Worcestershire
Civil Parish Elmbridge, Wychavon, Worcestershire
Civil Parish Elmley Lovett, Wychavon, Worcestershire



Report prepared by Worcestershire HER. Tel 01905 765560 or email archaeology@worcestershire.gov.uk. Information valid for three months from date of production.

	Trylor Iddio, Tryonaton, Troioddioidia	
Civil Parish	Wyre Piddle, Wychavon, Worcestershire	
Civil Parish		
Civil Parish		
Civil Parish	Stoulton, Wychavon, Worcestershire	
Civil Parish	St Peter the Great County, Worcester City, Worcestershire	
Civil Parish	South Littleton, Wychavon, Worcestershire	
Civil Parish	Salwarpe, Wychavon, Worcestershire	
Civil Parish	Pinvin, Wychavon, Worcestershire	
Civil Parish	Pershore, Wychavon, Worcestershire	
Civil Parish	Offenham, Wychavon, Worcestershire	
Civil Parish	Norton juxta Kempsey, Wychavon, Worcestershire	
Civil Parish	North Claines, Wychavon, Worcestershire	
Civil Parish	Martin Hussingtree, Wychavon, Worcestershire	
Civil Parish	Kidderminster, Wyre Forest, Worcestershire	
Civil Parish	Honeybourne, Wychavon, Worcestershire	
Civil Parish	Hill and Moor, Wychavon, Worcestershire	
Civil Parish	Hartlebury, Wychavon, Worcestershire	
Civil Parish	Hampton Lovett, Wychavon, Worcestershire	
Civil Parish	Hagley, Bromsgrove, Worcestershire	
Civil Parish	Fladbury, Wychavon, Worcestershire	
Civil Parish	Evesham, Wychavon, Worcestershire	

# **Associated Designations - None Recorded**

**Associated Historic Landscape Character Records - None Recorded** 

**Related Monuments - None Recorded** 

Finds recorded in associated Event records



Report prepared by Worcestershire HER. Tel 01905 765560 or email archaeology@worcestershire.gov.uk. Information valid for three months from date of production.

HER Number Site Name Record Type

WSM32194 Record for General Aerial Photographs of the General Parish Info

Parish of Evesham

## **Monument Types and Dates**

EVENT (MEDIEVAL - 1066 AD to 1539 AD)

Evidence UNSTRATIFIED FIND

## Description

AS1782 to AS1790 are Aerofilms general shots of Evesham town. Undated, but probably 1960s.

AS1791 St Joseph general shot of Evesham town

AS1792 to AS1796 are Aerofilms general shots of Evesham town. Undated, but probably 1960s.

AS1797 Glyde general shot of WSM26956

AS1798, AS1799 and AS1802 are Aerofilms general shots of Evesham town. Undated, but probably 1960s.

AS1800 Glyde shot of St Laurence's Church, Evesham and surrounding area.

AS1802. Glyde shot of WSM26957.

AS1832 Aerofilms shot of Evesham town, looking west.

AS1833 Shot of Evesham town looking north

AS1834 Aerofilms general shot of Evesham town, looking east

AS1835 Aerofilms general shot of Bengeworth, looking north.[1]-[25]

#### Sources

(1)	Aerial Photograph: Aerofilms Ltd. Unknown. Oblique view of Abbot Chryton's Wall, Boat Lane, Evesham.	SWR14945 AS1798
(2)	Aerial Photograph: Aerofilms Ltd. 1973. Oblique general view of Evesham, looking north.	SWR14951 AS1802
(3)	Aerial Photograph: Aerofilms Ltd. 1973. Oblique view of Evesham town, looking north east	SWR14939 AS1792
(4)	Aerial Photograph: Aerofilms Ltd. Unknown. Oblique photograph of Stourport Basin. Worcestershire Archaeological Service.	SWR14948 AS180
(5)	Aerial Photograph: St. Joseph, J. Unknown. Oblique view of Evesham town, looking north.	SWR14938 AS1791
(6)	Aerial Photograph: Aerofilms Ltd. 1973. Oblique view of Evesham town, looking south	SWR14935 AS1789
(7)	Aerial Photograph: Glyde, M. 1997. Oblique photograph of All Saints' Church, Evesham.	SWR14949 AS1800
(8)	Aerial Photograph: Aerofilms Ltd. Unknown. Oblique view of Evesham town, looking north west	SWR14932 AS1786
(9)	Aerial Photograph: Glyde, M. 1997. Oblique photograph of cropmarks, Evesham.	SWR14944 AS1797
(10)	Aerial Photograph: Aerofilms Ltd. 1973. Oblique photograph of Evesham Town, looking east.	SWR14986 AS1834



Report prepared by Worcestershire HER. Tel 01905 765560 or email archaeology@worcestershire.gov.uk. Information valid for three months from date of production.

(11)	Aerial Photograph: Aerofilms Ltd. 1973. Oblique view of Evesham town, looking east.	SWR14941 AS1794
(12)	Aerial Photograph: Aerofilms Ltd. Unknown. Oblique view of Evesham town, looking north.	SWR14931 AS1785
(13)	Aerial Photograph: Aerofilms Ltd. 1973. Oblique photograph of Evesham Town, looking west.	SWR14984 AS1832
(14)	Aerial Photograph: Aerofilms Ltd. Unknown. Oblique view of Evesham town, looking west	SWR14928 AS1782
(15)	Aerial Photograph: Aerofilms Ltd. Unknown. Oblique view of Evesham town, looking north west.	SWR14934 AS1788
(16)	Aerial Photograph: Aerofilms Ltd. 1973. Oblique photograph of Bengeworth, looking west.	SWR14987 AS1835
(17)	Aerial Photograph: Unknown. Unknown. Oblique photograph of Evesham Town, looking west.	SWR14985 AS1833
(18)	Aerial Photograph: Aerofilms Ltd. Unknown. Oblique view of Evesham, looking north.	SWR14946 AS1799
(19)	Aerial Photograph: Aerofilms Ltd. 1973. Oblique view of Evesham town, looking north.	SWR14943 AS1796
(20)	Aerial Photograph: Aerofilms Ltd. 1973. Oblique view of Evesham town, looking west	SWR14942 AS1795
(21)	Aerial Photograph: Aerofilms Ltd. Unknown. Oblique view of Evesham town, looking north	SWR14933 AS1787
(22)	Aerial Photograph: Aerofilms Ltd. Unknown. Oblique view of Evesham town, looking north	SWR14930 AS1784
(23)	Aerial Photograph: Aerofilms Ltd. Unknown. Oblique view of Evesham town, looking west	SWR14929 AS1783
(24)	Aerial Photograph: Aerofilms Ltd. 1973. Oblique view of Evesham town, looking west	SWR14940 AS1793
(25)	Aerial Photograph: Aerofilms Ltd. 1973. Oblique view of Evesham town, looking south west.	SWR14937 AS1790

# Location



Report prepared by Worcestershire HER. Tel 01905 765560 or email archaeology@worcestershire.gov.uk. Information valid for three months from date of production.

**National Grid Reference** 

SP 0374 4338 Sheet No. SP04SW

**Administrative Areas** 

Civil Parish Evesham, Wychavon, Worcestershire

**Associated Designations - None Recorded** 

**Associated Historic Landscape Character Records - None Recorded** 

**Related Monuments - None Recorded** 

Finds recorded in associated Event records



Report prepared by Worcestershire HER. Tel 01905 765560 or email archaeology@worcestershire.gov.uk. Information valid for three months from date of production.

HER Number Site Name Record Type

WSM32203 Unlocated Finds within the Parish of Badsey, General Parish Info

Worcestershire

## **Monument Types and Dates**

EVENT (ROMAN 1ST CENTURY AD to PRE CONQUEST - 43 AD to 999 AD)

Evidence UNSTRATIFIED FIND

## Description

Finds by a metal detectorist include a copper Dolphin brooch originally silvered dating to the 1st century, two silver Roman coins and a decorated diamond shaped copper alloy object with a form of attachment on one side. [1]

A small assemblage of late Iron Age to Roman finds including coins and flue tiles reported as coming from Badsey Fields was located as part of an ongoing WHEAS project P2898. [2]

#### **Sources**

(1\*) Record card: Not Known. 2002. Finds Enquiry Form 6/02. WHEAS. SWR982

(2) Personal Comment: Jacobs, A. 2006. Location and identification of finds as SWR10270 part of "Unlocking the past: collections and HER enhancement" project funded by ASLF. WHEAS.

## Location

**National Grid Reference** 

SP 0778 4302 Sheet No. SP04SE

**Administrative Areas** 

Civil Parish Badsey, Wychavon, Worcestershire

**Associated Designations - None Recorded** 

Associated Historic Landscape Character Records - None Recorded

**Related Monuments - None Recorded** 

Finds recorded in associated Event records





Report prepared by Worcestershire HER. Tel 01905 765560 or email archaeology@worcestershire.gov.uk. Information valid for three months from date of production.

HER Number Site Name Record Type

WSM35820 Unlocated and Unstratified Finds from the Parish of General Parish Info

Offenham

## **Monument Types and Dates**

EVENT (NEOLITHIC - 4000 BC to 2351 BC)
Evidence UNSTRATIFIED FIND

## Description

Prehistoric, Roman and medieval finds from "Debden Cottage, Offenham" located as part of and ongoing WHEAS project P2898 not yet recorded [1]

Stone Axe previously recorded as WSM02834 [2]

Victoria County History reports in 1901 "Offenham. A celt of black stone was dug up in a ditch in this parish and is now in the possesion of the Reverend F S Taylor. It is 3 inches in length, 2 inches in width at one end, 1 and five eighths inches at the other and has been sharpened at both ends." [3]

In 1957 it is noted that a blackstone axe of comparable measurement and no provenance was in the Birmingham University Geological Museum [4]

Silver gilt gargoyle artefact of unknown date found by metal detector.[5]

#### Sources

(1) Personal Comment: Jacobs, A. 2006. Location and identification of finds as SWR10270 part of "Unlocking the past: collections and HER enhancement" project funded by ASLF. WHEAS.

- Personal Comment: Bryant, V A. . Personal Comment on setting up/editing SWR494 record. WHEAS.
- (3) Bibliographic reference: Doubleday H Arthur. 1901. A History of the County of SWR2286 Worcestershire, Volume 1. Victoria County History. 193
  <a href="http://www.british-history.ac.uk/catalogue.asp?qid=37">http://www.british-history.ac.uk/catalogue.asp?qid=37</a>
- (4\*) Bibliographic reference: Smith, C.N.S.. 1957. A catalogue of the Prehistoric SWR1935 finds from Worcestershire. Transactions of the Worcestershire Archaeological . 12
- (5\*) Record card: Bolton, A.. 2009. Treasure Act 1996 Receipt Silver Gilt SWR11850 Gargoyle Artefact, Offenham.

## Location

## **National Grid Reference**

SP 0606 4603 Sheet No. SP04NE

**Administrative Areas** 

Civil Parish Offenham, Wychavon, Worcestershire

Associated Designations - None Recorded

Associated Historic Landscape Character Records - None Recorded





Report prepared by Worcestershire HER. Tel 01905 765560 or email archaeology@worcestershire.gov.uk. Information valid for three months from date of production.

## **Related Monuments - None Recorded**

**Associated Finds** 

FWR10791 POLISHED AXEHEAD (1) (NEOLITHIC - 4000 BC to 2351 BC) STONE FWR11741 UNIDENTIFIED OBJECT (1) SILVER



Report prepared by Worcestershire HER. Tel 01905 765560 or email archaeology@worcestershire.gov.uk. Information valid for three months from date of production.

AS2163

HER Number Site Name Record Type

WSM35986 Record for general aerial photographs in the parish General Parish Info

of Badsey

## **Monument Types and Dates**

Village, looking south.

## Description

1960s aerial photographs. AS2162-AS2165 Oblique black and white images of Badsey village (undated).[1][2][3][4]

#### Sources

(2)

(1) Aerial Photograph: Aerofilms Ltd. Unknown. Oblique photograph of Badsey SWR15278 Village, looking north. AS2162

Aerial Photograph: Aerofilms Ltd. Unknown. Oblique photograph of Badsey SWR15279

(3) Aerial Photograph: Aerofilms Ltd. Unknown. Oblique photograph of Badsey Village, looking roughly north. SWR15280 AS2164

(4) Aerial Photograph: Aerofilms Ltd. Unknown. Oblique photograph of Badsey SWR15281
 Village, looking south.

#### Location

**National Grid Reference** 

SP 0778 4302 Sheet No. SP04SE

**Administrative Areas** 

Civil Parish Badsey, Wychavon, Worcestershire

Associated Designations - None Recorded

Associated Historic Landscape Character Records - None Recorded

**Related Monuments - None Recorded** 

Finds recorded in associated Event records





Report prepared by Worcestershire HER. Tel 01905 765560 or email archaeology@worcestershire.gov.uk. Information valid for three months from date of production.

HER Number Site Name Record Type

WSM36917 General Information for the parish of Badsey General Parish Info

**Monument Types and Dates** 

UNASSIGNED (Unknown date)

Evidence PLACENAME EVIDENCE

RIDGE AND FURROW (LATE 11TH CENTURY AD to 19TH CENTURY AD - 1066 AD to 1900 AD)

Evidence EARTHWORK

Description

Blackminster and the Hundred of Blackenhurst.[1]

Ridge and furrow survey carried out by Badsey.[2][3]

**Sources** 

(1\*) Bibliographic reference: Cox D C. 2006. Blackminster and the Hundred of SWR4224

Blackenhurst. Transactions of the Worcestershire Archaeological .

(2\*) Record card: Jerram, T.. 2000. Ridge and Furrow Survey: Badsey. . SWR4307

(3) Digital archive: White, P... Ridge and Furrow Survey Database. WHEAS. SWR4316

Location

**National Grid Reference** 

SP 0778 4302 Sheet No. SP04SE

**Administrative Areas** 

Civil Parish Badsey, Wychavon, Worcestershire

Associated Designations - None Recorded

Associated Historic Landscape Character Records - None Recorded

Related Monuments - None Recorded

Finds recorded in associated Event records





Report prepared by Worcestershire HER. Tel 01905 765560 or email archaeology@worcestershire.gov.uk. Information valid for three months from date of production.

HER Number Site Name Record Type

WSM37177 World War 2 Bombing Incidents in Worcestershire; General Parish Info

Parish of Evesham

## **Monument Types and Dates**

BOMB SITE (World War Two - 1939 AD to 1945 AD)

Evidence DOCUMENTARY EVIDENCE

## Description

Thursday 29th August 1940. Two High Explosive bombs dropped at Greenhill. One house damaged and one person injured. Friday/Saturday 6/7th September 1940. Bombs dropped at Clark's Hill, Hampton, Evesham.

Thursday 12th December 1940. Twelve high explosives dropped at Evesham. A land mine dropped on the Evesham to Broadway Road at Bengehill. [1][2]

#### Sources

(1\*) Record card: Wilks, Mick. 2006. Bombing Raids in Worcestershire During SWR5336 World War 2. Defence of Worcestershire Project. p2

(2) Bibliographic reference: Kedward Brian. Not Known. Angry Skies Across the SWR4479 Vale. Private Publications.

#### Location

#### **National Grid Reference**

SP 0374 4338 Sheet No. SP04SW

## **Administrative Areas**

Civil Parish Evesham, Wychavon, Worcestershire

## Associated Designations - None Recorded

**Associated Historic Landscape Character Records - None Recorded** 

**Related Monuments - None Recorded** 

Finds recorded in associated Event records





Report prepared by Worcestershire HER. Tel 01905 765560 or email archaeology@worcestershire.gov.uk. Information valid for three months from date of production.

HER Number Site Name Record Type

WSM37179 World War 2 Bombing Incidents in Worcestershire; General Parish Info

Parish of Aldington

## **Monument Types and Dates**

BOMB SITE (World War Two - 1939 AD to 1945 AD)

Evidence DOCUMENTARY EVIDENCE

## Description

Ten high explosive bombs dropped at Aldington.[1][2]

Friday 25th October 1940. Two high explosives dropped at Aldington.[1][2]

## Sources

(1\*) Record card: Wilks, Mick. 2006. Bombing Raids in Worcestershire During SWR5336 World War 2. Defence of Worcestershire Project.

(2) Bibliographic reference: Kedward Brian. Not Known. Angry Skies Across the SWR4479 Vale. Private Publications.

#### Location

#### **National Grid Reference**

SP 0581 4447 Sheet No. SP04SE

## **Administrative Areas**

Civil Parish Bredon's Norton, Wychavon, Worcestershire

## Associated Designations - None Recorded

**Associated Historic Landscape Character Records - None Recorded** 

**Related Monuments - None Recorded** 

Finds recorded in associated Event records





Report prepared by Worcestershire HER. Tel 01905 765560 or email archaeology@worcestershire.gov.uk. Information valid for three months from date of production.

HER Number Site Name Record Type

WSM37274 Site of Aldington Sidings, Aldington

Monument

**Monument Types and Dates** 

**Description** 

Sources - None recorded

Location

**National Grid Reference** 

SP 0578 4474 Sheet No. SP04SE

**Administrative Areas** 

Civil Parish Aldington, Wychavon, Worcestershire

**Associated Designations - None Recorded** 

Associated Historic Landscape Character Records - None Recorded

**Related Monuments - None Recorded** 

Finds recorded in associated Event records



Report prepared by Worcestershire HER. Tel 01905 765560 or email archaeology@worcestershire.gov.uk. Information valid for three months from date of production.

HER Number Site Name Record Type

WSM37409 Stone Cottage, Village Street, Aldington Building

**Monument Types and Dates** 

HOUSE (17TH CENTURY AD to 21ST CENTURY AD - 1686 AD to 2050 AD)

Evidence EXTANT BUILDING

Main building

RUBBLE

material

Main building T

material

TILE

## Description

Cottage 1686 extended 18th century, with some mid-20th century alterations. Coursed rubble with machine tile roof. L-plan with stack at junction, limb to south is 18th century, Stone Cottage; the limb to the east is 17th century, Stuart Cottage. One storey with attic lit by two gabled dormers to left and a 3-light stone mullioned window with square label to right-hand gable. The date 1686 is cut into the lintel of this window. Ground floor: two casements to left, another 3-light stone mullioned window to right; entrance to left, roughly central under a timber lintel, entrance to other house in right-hand wall.[1][2]

#### Sources

(1) Digital archive: English Heritage. Reg updates. THE NATIONAL HERITAGE SWR2380 LIST FOR ENGLAND. English Heritage.

http://www.english-heritage.org.uk/professional/protection/process/national-heritage-list-for-england/

(2) Digital archive: English Heritage. 2000. Images of England. English Heritage SWR9341 website of Listed buildings. English Heritage.

http://www.imagesofengland.org.uk

## Location

**National Grid Reference** 

SP 0642 4395 Sheet No. SP04SE

**Administrative Areas** 

Civil Parish Aldington, Wychavon, Worcestershire

**Associated Designations** 

Listed Building (II) - 1081598 STONE COTTAGE AND STUART Active DWR3678

**COTTAGE** 

Associated Historic Landscape Character Records - None Recorded

**Related Monuments - None Recorded** 

Finds recorded in associated Event records

#### WSM38055 **HER Number**



Report prepared by Worcestershire HER. Tel 01905 765560 or email archaeology@worcestershire.gov.uk. Information valid for three months from date of production.

**HER Number** Site Name **Record Type** 

WSM38055 Barn to the rear of Manor House, Village Street, Building

Aldington

## **Monument Types and Dates**

BARN (17TH CENTURY AD to 21ST CENTURY AD - 1650 AD to 2050 AD)

Evidence **EXTANT BUILDING** 

Main building

material

**RUBBLE** 

Main building

material

TILE

## Description

Barn. 17th century with some early 20th century alterations. Coursed rubble with tile roof. Nine bays aligned east/west, three threshing floors with porches on north side. North front: three porches have half-hipped roofs, with shelter sheds formed by lean-to roofs between. Interior: roof trusses have tie-beams and two raking struts. [1][5]

At rear of Manor House is a nine-bay 17th centry barn of coursed rubble with three half-hipped wagon porches to the north. [2]

Photographs available in Badsey Photographic Survey of 1968. [3]

Report of Building Recording at Aldington Triple Barns and Mill Cottage by 110 Archaeology in 2012. [4]

The Manor House and Aldington Court, Aldington. Partially extant 17th century listed farmstead with unconverted buildings. Loose courtyard with L-plan range plus detached buildings to the third side of the yard. Additional, prominent detached elements to the main plan, including a smaller secondary yard. The farmhouse is attached to the agricultural range. There has been a partial loss (less than 50%) of traditional buildings. Located within or in association to a village. Large modern sheds are located to the side of the site. [6][7]

West Midlands Farmsteads and Landscapes Project Regional Statement [8]

Worcestershire Farmsteads Guidance: Part 1 Farmsteads Assessment Framework and Part 2 Worcestershire Farmsteads Character Statement [9][10]

Farmhouse: 17th century. Ashlar and stucco on stone, slate roof. Working building(s): 17th century. Coursed rubble, tile roof. Aldington Court appears to have become the service wing of the Manor House when the latter was constructed. Remodelled in the 19th century [11]

## Sources

- Digital archive: English Heritage. 2000. Images of England. English Heritage SWR9341 website of Listed buildings. English Heritage. http://www.imagesofengland.org.uk
- (2) Bibliographic reference: Brooks, A, and Pevsner, N. 2007. The Buildings of SWR5489 England: Worcestershire. Yale University Press. 104
- (3\*)Index: . 2008. The Badsey Society Photographic Survey 1968. . SWR9792
- (4) Unpublished document: Cook. S & Atherton. J. 2012. Aldington Manor Farm SWR21778 Buildings Triple Barn and East Range, Mill Lane, Aldington. 110 Archaeology.
- Digital archive: English Heritage. Reg updates. THE NATIONAL HERITAGE (5)SWR2380 LIST FOR ENGLAND. English Heritage. http://www.english-heritage.org.uk/professional/protection/process/nationalheritage-list-for-england/





Report prepared by Worcestershire HER. Tel 01905 765560 or email archaeology@worcestershire.gov.uk. Information valid for three months from date of production.

(6)	Digital archive: Gough, E. 2006. Worcestershire Historic Farmsteads and
	Landscapes Project - GIS Layer. Worcestershire Historic Environment and
	Archaeolog.

SWR9231

(7) Bibliographic reference: Hathaway, E, Lake, J and A, Mindykowski. 2012. Worcestershire Historic Farmsteads Characterisation Project (The West Midlands Farmsteads and Landscapes Project). SWR22519

(8) Bibliographic reference: Lake, J and B, Edwards. 2010. West Midlands Farmsteads and Landscapes Project Regional Statement.

SWR22520

(9) Bibliographic reference: Lake, J, Hathaway, E, Mindykowski, A and Robson Glyde, S. 2014. Worcestershire Farmsteads Guidance: Part 1 Farmsteads Assessment Framework.

SWR22523

(10) Bibliographic reference: Lake, J, Mindykowski, A and Robson Glyde, S. 2014. SWR22524 Worcestershire Farmsteads Guidance: Part 2 Worcestershire Farmsteads Character Statement.

(11) Personal Comment: Hathaway, E. 2007 - 2013. Worcestershire Historic Farmsteads and Landscapes Project - Personal Comments.

SWR22517

#### Location

## **National Grid Reference**

SP 0647 4404 Sheet No. SP04SE

## **Administrative Areas**

Civil Parish Aldington, Wychavon, Worcestershire

## **Associated Designations**

Listed Building (II) - 1081596 BARN ABOUT 10 METRES EAST OF THE Active DWR3816

MANOR HOUSE

## Associated Historic Landscape Character Records - None Recorded

## **Related Monuments - None Recorded**

# Finds recorded in associated Event records

## **Associated Events/Activities**

Building Recording of Millstone Cottage (East range), Aldington Manor in 2012 (Event - Survey. Ref: WSM46081)





Report prepared by Worcestershire HER. Tel 01905 765560 or email archaeology@worcestershire.gov.uk. Information valid for three months from date of production.

HER Number Site Name Record Type

WSM38056 1 and 2 Mill Lane (The Hop Kilns), Aldington Building

**Monument Types and Dates** 

FARMSTEAD (17TH CENTURY AD to 21ST CENTURY AD - 1601 AD to 2050 AD)

Evidence CARTOGRAPHIC EVIDENCE

HOUSE (17TH CENTURY AD to 21ST CENTURY AD - 1650 AD to 2050 AD)

Evidence EXTANT BUILDING

Main building ASHLAR

material

Main building RUBBLE

material

Main building TILE

material

## Description

House, now two. 17th century, extended 1882 and remodelled late 20th century. Coursed lias rubble with ashlar dressings and machine tile roof. Two storeys with large gabled stair tower projecting to right of centre. 4 + 1 + 1 windows to first floor, all 20th century single-light casements. That to stair tower has a chamfered surround. Ground floor has a garage to left-hand corner. Entrances to left of stair tower and in right-hand return wall of same have 20th century half-glazed doors. [1]

Photographic evidence shows that there was a parallel rear range with near identical end gable. Date stone above opening appears to be 1889. The stonework is clearly of different style, being of regular coursed shaped stone unlike the other range which is of coursed rubble construction. These ranges were linked by a distinctive first floor wooden jettied gallary with catslide roof. Demolished post 1963. [2]

The Manor House and Aldington Court, Aldington. Partially extant 17th century listed farmstead with unconverted buildings. Loose courtyard with L-plan range plus detached buildings to the third side of the yard. Additional, prominent detached elements to the main plan, including a smaller secondary yard. The farmhouse is attached to the agricultural range. There has been a partial loss (less than 50%) of traditional buildings. Located within or in association to a village. Large modern sheds are located to the side of the site. [3][4]

West Midlands Farmsteads and Landscapes Project Regional Statement [5]

Worcestershire Farmsteads Guidance: Part 1 Farmsteads Assessment Framework and Part 2 Worcestershire Farmsteads Character Statement [6][7]

Farmhouse: 17th century. Ashlar and stucco on stone, slate roof. Working building(s): 17th century. Coursed rubble, tile roof. Aldington Court appears to have become the service wing of the Manor House when the latter was constructed. Remodelled in the 19th century [8]

#### Sources

Bibliographic reference: Lake, J, Mindykowski, A and Robson Glyde, S. 2014. SWR22524 Worcestershire Farmsteads Guidance: Part 2 Worcestershire Farmsteads Character Statement.

- (1) Digital archive: English Heritage. 2000. Images of England. English Heritage SWR9341 website of Listed buildings. English Heritage. <a href="http://www.imagesofengland.org.uk">http://www.imagesofengland.org.uk</a>
- (2\*) Index: . 2008. The Badsey Society Photographic Survey 1968. . SWR9792
- (3) Digital archive: Gough, E. 2006. Worcestershire Historic Farmsteads and Landscapes Project - GIS Layer. Worcestershire Historic Environment and Archaeolog.



Report prepared by Worcestershire HER. Tel 01905 765560 or email archaeology@worcestershire.gov.uk. Information valid for three months from date of production.

(4) Bibliographic reference: Hathaway, E, Lake, J and A, Mindykowski. 2012. Worcestershire Historic Farmsteads Characterisation Project (The West Midlands Farmsteads and Landscapes Project).

SWR22519

(5) Bibliographic reference: Lake, J and B, Edwards. 2010. West Midlands Farmsteads and Landscapes Project Regional Statement.

SWR22520

(6) Bibliographic reference: Lake, J, Hathaway, E, Mindykowski, A and Robson Glyde, S. 2014. Worcestershire Farmsteads Guidance: Part 1 Farmsteads Assessment Framework.

SWR22523

(7) Bibliographic reference: Lake, J, Mindykowski, A and Robson Glyde, S. 2014. SWR22524 Worcestershire Farmsteads Guidance: Part 2 Worcestershire Farmsteads Character Statement.

(8) Personal Comment: Hathaway, E. 2007 - 2013. Worcestershire Historic Farmsteads and Landscapes Project - Personal Comments.

SWR22517

#### Location

**National Grid Reference** 

SP 0646 4407 Sheet No. SP04SE

**Administrative Areas** 

Civil Parish Aldington, Wychavon, Worcestershire

**Associated Designations** 

Listed Building (II) - 1081595 THE HOP KILNS Active DWR3817

Associated Historic Landscape Character Records - None Recorded

**Related Monuments - None Recorded** 

Finds recorded in associated Event records





Report prepared by Worcestershire HER. Tel 01905 765560 or email archaeology@worcestershire.gov.uk. Information valid for three months from date of production.

HER Number Site Name Record Type

WSM38057 Thatched Cottage, Village Street, Aldington Building

**Monument Types and Dates** 

TIMBER FRAMED HOUSE (17TH CENTURY AD to 21ST CENTURY AD - 1675 AD to 2050 AD)

Evidence EXTANT BUILDING

Main building

RENDER

material

Main building THATCH

material

Main building TIMBER

material

## Description

House. Late 17th century with some mid-20th century restoration. Timber-frame with rendered infill on stone plinth, thatched roof. Probably two framed bays with central stack, aligned gable end onto street. One storey with attic lit by a 2-light casement in the gable. Ground floor has a 3-light casement, with a 20th century lean- to to right containing entrance in corner of right-hand return wall. Framing: two rectangular panels high, gable above rendered. Included for group value. [1][2]

#### Sources

(1) Digital archive: English Heritage. Reg updates. THE NATIONAL HERITAGE SWR2380 LIST FOR ENGLAND. English Heritage.

http://www.english-heritage.org.uk/professional/protection/process/national-heritage-list-for-england/

(2) Digital archive: English Heritage. 2000. Images of England. English Heritage SWR9341 website of Listed buildings. English Heritage.

Location

**National Grid Reference** 

SP 0641 4399 Sheet No. SP04SE

http://www.imagesofengland.org.uk

**Administrative Areas** 

Civil Parish Aldington, Wychavon, Worcestershire

**Associated Designations** 

Listed Building (II) - 1081597 THATCHED COTTAGE Active DWR3818

Associated Historic Landscape Character Records - None Recorded

**Related Monuments - None Recorded** 

Finds recorded in associated Event records





Report prepared by Worcestershire HER. Tel 01905 765560 or email archaeology@worcestershire.gov.uk. Information valid for three months from date of production.

HER Number Site Name Record Type

WSM38058 The Old House, Village Street, Aldington Building

**Monument Types and Dates** 

HOUSE (18TH CENTURY AD to 21ST CENTURY AD - 1701 AD to 2050 AD)

Evidence EXTANT BUILDING

Main building

BRICK

material

Main building STONE

material

Main building TILE

material

## Description

House. Early 18th century, extended late 19th century. Brick with stone dressings, and tile roof, gable-end stacks to original house. Two storeys, dentilled brick cornice, brick band, ashlar quoins, lias plinth to centre, extended each side with dentilled brick cornice. 1 + 3 + 1 timber cross-windows. Ground floor has 1+ 2 + 1 windows, those to centre having cambered heads. Central entrance has a 20th century gabled rustic porch; wooden architrave under segmental head with 18th century ledged and boarded door. [1] [2]

#### Sources

(1) Digital archive: English Heritage. Reg updates. THE NATIONAL HERITAGE SWR2380 LIST FOR ENGLAND. English Heritage.

http://www.english-heritage.org.uk/professional/protection/process/national-heritage-list-for-england/

(2) Digital archive: English Heritage. 2000. Images of England. English Heritage SWR9341 website of Listed buildings. English Heritage.

http://www.imagesofengland.org.uk

## Location

**National Grid Reference** 

SP 0642 4398 Sheet No. SP04SE

**Administrative Areas** 

Civil Parish Aldington, Wychavon, Worcestershire

Associated Designations

Listed Building (II) - 1350007 THE OLD HOUSE Active DWR3819

Associated Historic Landscape Character Records - None Recorded

Related Monuments - None Recorded

Finds recorded in associated Event records





Report prepared by Worcestershire HER. Tel 01905 765560 or email archaeology@worcestershire.gov.uk. Information valid for three months from date of production.

HER Number Site Name Record Type

WSM38457 Parish of Badsey, Portable Antiquities Scheme General Parish Info

**Monument Types and Dates** 

EVENT (ROMAN - 43 AD to 410 AD)

Evidence UNSTRATIFIED FIND

## Description

WAW-AA3BB8. Base Silver coin. Recorded during Hidden Treasures Roadshow [1].

WAW-AA9AD5. An incomplete copper alloy Roman chatelaine plate brooch. The body of the brooch is a rectangular shape with a pointed upper edge. In the centre of the body there is a high-relief slightly hollow conical. Protruding from the upper three corners are integral decorative lugs, and from the lower two corners of the brooch there is a hinge. The central conical is decorated with low relief inverted triangular cells, 6 in total, one has traces of red enamel which is now a light green colour. On the body of the brooch, around the central conical there are more triangular cells, which some may have traces of yellow enamel within. The upper central lug is almost circular in plan and has a four petalled flower as decoration. Three of the fields around the flower are filled with yellow enamel, the fourth has blue enamel. The lugs on the upper side corners of the brooch are also circular with a central circular cell. There is possibly enamel within the field around this cell, but it is unclear whether there is any enamel in the central cell of the lug. The hinges on the lower corner are formed by integral lug with holes running through, there are traces copper alloy wire within the hinges. Johns illustrates a similar complete example (Figure 7.22) and discusses that these brooches are not often common Romano-British finds The reverse of the brooch is undecorated. Along the lower edge of the brooch there are two vertical lugs which provide the hinge mechanism for the pin. The pin is made from cast copper alloy and is hinged to the lugs with a fragment of copper alloy wire. The catch plate is at the upper most central corner/lug, and is complete. The surface of the bracelet has a well developed mid green patina. All the toiletry set is missing. It measures 40.6mm long and, 40.3mm wide. It weighs 12.79g [2].

WMID664. Brooch. Wings are incomplete, one wing is missing. The remaining wing is slightly concave, but not enough to contain a spring. No decoration is obvious on the bow. The catchplate is incomplete [3].

## **Sources**

- (1) Internet Site: British Museum. 2007. Portable Antiquities Scheme.. The British SWR9225 Museum. WAW-AA3BB8 <a href="http://www.findsdatabase.org.uk">http://www.findsdatabase.org.uk</a>
- (2) Internet Site: British Museum. 2007. Portable Antiquities Scheme.. The British SWR9225 Museum. WAW-AA9AD5 <a href="http://www.findsdatabase.org.uk">http://www.findsdatabase.org.uk</a>
- (3) Internet Site: British Museum. 2007. Portable Antiquities Scheme.. The British SWR9225 Museum. WMID664 http://www.findsdatabase.org.uk

## Location

**National Grid Reference** 

SP 0778 4302 Sheet No. SP04SE

**Administrative Areas** 

Civil Parish Badsey, Wychavon, Worcestershire

**Associated Designations - None Recorded** 

Associated Historic Landscape Character Records - None Recorded

**Related Monuments - None Recorded** 

#### Associated Finds





Report prepared by Worcestershire HER. Tel 01905 765560 or email archaeology@worcestershire.gov.uk. Information valid for three months from date of production.

FWR129	COIN (1) (3RD CENTURY AD - 269 AD to 271 AD)	SILVER
FWR130	UNIDENTIFIED OBJECT (1) (ROMAN 1ST CENTURY AD to 3RD	COPPER ALLOY
	CENTURY AD - 100 AD to 300 AD)	
FWR131	UNIDENTIFIED OBJECT (1) (ROMAN - 43 AD to 410 AD)	COPPER ALLOY



Report prepared by Worcestershire HER. Tel 01905 765560 or email archaeology@worcestershire.gov.uk. Information valid for three months from date of production.

HER Number Site Name Record Type

WSM38494 Parish of Offenham, Portable Antiquities Scheme General Parish Info

**Monument Types and Dates** 

EVENT (IRON AGE - 800 BC to 42 AD)

Evidence UNSTRATIFIED FIND

EVENT (ROMAN - 43 AD to 410 AD)

Evidence UNSTRATIFIED FIND

## **Description**

WMID4310. Cosmetic mortar. The loop is turned over, and is square in cross-section. The bow has quite thin walls compared to other examples. The bow quite elongated before broadening out, however once the bow broadens it is incomplete, and the edge is broken and abraded. The keel of the bow seems to be at its broadest point, and therefore suggests that it is nearly complete as the bow rises in profile quite steeply. The bow in cross-section is always a 'u' shape. At the keel of the bow, on the interior surface, there is corrosion which does not occur elsewhere. The corrosion is mainly green encrustation with traces of red copper oxide corrosion as well. Otherwise the object has a mid blue/green patina [1].

WMID4311. Miniature Object. The pommel is a trapezoidal shape in plan with rounded corners. In cross-section the pommel is an oval shape. The grip tapers towards the blade in plan. The grip appears to be decorated with horizontal grooves. The blade has parallel edges which are distorted on the lower portion of the blade due to ?damage, but not recent damage. The blade, in cross-section, is triangular before becoming distorted and then it appears to have been flattened. The only decoration on the item is a fine horizontal groove at the top of the blade. The majority of the surface has a red/brown colour, a conservator has suggested the sword maybe made of just copper. There are also traces of a beige coloured coating, particularly on the grip. On this coating there are even smaller traces of gilding [2].

WMID4312. Unidentified Object. The object is an elongated sub-triangular shape in plan. The base edge is slightly concave. The upper corner is slightly bulbous in plan with a small protruding '<' shape in one side edge. One face of this area has two oblique grooves forming a '/' shape. The surface of the item is heavily corroded, which expands up from the original surface. Some copper oxide corrosion is visible also [3].

WMID4313. Figurine. The object is a stylised finger tip which probably dates from the Roman period, although a later date is also possible. In plan it is rectangular. The two longer sides taper slightly, one of the narrow edges is rounded and the opposite edge is broken. This is not a recent break. The upper surface convex and the reverse is flat at its base. There is a crescentric incised line which represents the lower edge of the finger nail. Below this are two obliquely curved incised lines adding definition to the skin of the finger. The item has a slightly pitted dark green patina [4].

## Sources

- (1) Internet Site: British Museum. 2007. Portable Antiquities Scheme.. The British SWR9225 Museum. WMID4310
  - http://www.findsdatabase.org.uk
- (2) Internet Site: British Museum. 2007. Portable Antiquities Scheme.. The British SWR9225 Museum. WMID4311
  - http://www.findsdatabase.org.uk
- (3) Internet Site: British Museum. 2007. Portable Antiquities Scheme.. The British SWR9225 Museum. WMID4312
  - http://www.findsdatabase.org.uk
- (4) Internet Site: British Museum. 2007. Portable Antiquities Scheme.. The British SWR9225 Museum. WMID4313
  - http://www.findsdatabase.org.uk

## Location

## **National Grid Reference**

SP 0606 4603 Sheet No. SP04NE





Report prepared by Worcestershire HER. Tel 01905 765560 or email archaeology@worcestershire.gov.uk. Information valid for three months from date of production.

## **Administrative Areas**

Civil Parish Offenham, Wychavon, Worcestershire

## **Associated Designations - None Recorded**

## Associated Historic Landscape Character Records - None Recorded

#### **Related Monuments - None Recorded**

#### Associated Finds

FWR10115 UNIDENTIFIED OBJECT (1) (ROMAN - 43 AD to 410 AD)

FWR10116 UNIDENTIFIED OBJECT (1) (ROMAN - 43 AD to 410 AD)

COPPER ALLOY

COPPER ALLOY

COPPER ALLOY

CENTURY AD - 800 BC to 410 AD)

COPPER ALLOY

COPPER ALLOY

COPPER ALLOY

COPPER ALLOY

COPPER ALLOY

FWR10118 UNIDENTIFIED OBJECT (1) (ROMAN - 43 AD to 410 AD) COPPER ALLOY





Report prepared by Worcestershire HER. Tel 01905 765560 or email archaeology@worcestershire.gov.uk. Information valid for three months from date of production.

HER Number Site Name Record Type

WSM38509 Corner Cottage and Forge, Main Street, Aldington Building

**Monument Types and Dates** 

FORGE (Unknown date)

Evidence CONJECTURAL EVIDENCE

HOUSE (17TH CENTURY AD to 21ST CENTURY AD - 1650 AD to 2050 AD)

Evidence EXTANT BUILDING

Main building BRICK

material

Main building RUBBLE

material

Main building STONE

material

Main building TILE

material

## Description

House and forge, now house and garage. 17th century with early 19th century remodelling. Painted coursed rubble with ashlar quoins, extended in painted brick; tile roof, hipped over forge to left. Ridge stacks with diamond shafts. One storey with attic lit by three 2-light casements in brick gables. Ground floor has three 2-light casements. The entrances between have Tudor arches to recesses containing ledged and boarded 19th century doors. [1]

## Sources

(1) Digital archive: English Heritage. 2000. Images of England. English Heritage SWR9341 website of Listed buildings. English Heritage.

http://www.imagesofengland.org.uk

#### Location

**National Grid Reference** 

SP 0640 4408 Sheet No. SP04SE

**Administrative Areas** 

Civil Parish Aldington, Wychavon, Worcestershire

**Associated Designations** 

Listed Building (II) - 1350005 CORNER COTTAGE AND GARAGE Active DWR3880

Associated Historic Landscape Character Records - None Recorded

**Related Monuments - None Recorded** 

Finds recorded in associated Event records





Report prepared by Worcestershire HER. Tel 01905 765560 or email archaeology@worcestershire.gov.uk. Information valid for three months from date of production.



Report prepared by Worcestershire HER. Tel 01905 765560 or email archaeology@worcestershire.gov.uk. Information valid for three months from date of production.

HER Number Site Name Record Type

WSM38650 Parish of Evesham, Portable Antiquities Scheme General Parish Info

**Monument Types and Dates** 

EVENT (IRON AGE - 800 BC to 42 AD)

Evidence UNSTRATIFIED FIND

EVENT (ROMAN - 43 AD to 410 AD)

Evidence UNSTRATIFIED FIND

EVENT (EARLY MEDIEVAL - 411 AD to 1065 AD)

Evidence UNSTRATIFIED FIND

EVENT (MEDIEVAL - 1066 AD to 1539 AD)

Evidence UNSTRATIFIED FIND EVENT (POST MEDIEVAL - 1540 AD to 1900 AD)

Evidence UNSTRATIFIED FIND

## Description

WAW-739F07. Roman Coin: it is either an as or a dupondius. Both of these dominations were in use from 23 BC to 260 AD. The style of the bust may suggest a 1st century date for this coin. It is very worn, therefore the legends are not visible [1].

WAW-89BDE3. A cast lead or lead alloy button. The button head is sub-circular in plan, the front is domed and the back flat. The back has a central integral loop, which is not sited on a stem terminal. The front of the head is decorated with a high-relief cross pattee with a central pellet, and the arms of the cross having transverse ridges. The surface has a matt beige coloured patina. The diameter of the head is 11.55mm diameter and 15.68mm long from the apex of the loop to the furthest edge of the head. It weighs 3.3g. Egan and Pritchard (Egan and Pritchard 2002 Dress Accessories Boydell Press) illustrate similar buttons, particularly, No. 1381 which is decorated and described as cast from a three-part mould. These buttons date to early 13th to 14th century [2].

WAW-969902. A Post Medieval cast lead or lead alloy cloth seal. It is composed of two sub-circular discs linked with an integral ribbon. The ribbon is folded in half, thereby the two discs lay over each other with the stud passing through the perforation in the second disc. Both discs have then been flattened and stamped with '?f // W' on one face and 'L 8' on the other. The 'f' shaped figure may be a privy mark which identifies an artisan dyer (Egan G. 1992 Leaden cloth Seals Datasheet 3 Finds Research Group 700-1700 p. 4). The surface of the seal has oxidised forming a mottled cream/grey colour. It measures 24.79mm long, 18.11mm wide and 4.15mm thick. It weighs 7.7g. Cloth seals were in use between the 14th and 18th centuries (Egan, G. 1989 'Leaden Seals for Textiles – Some Archaeological Evidence Relating to Fabric and Trade' Costume No. 23) as a form of quality control. The seal probably dates to the 16th to 17th centuries [3].

WAW-A9F8D5. Medieval Coin: halfpenny of Edward I, II or III [4].

WAW-AE3AA5. A Post Medieval cast lead or lead alloy cloth seal. It is composed of a large sub-circular discs with a possible smaller second disc on the reverse. It is unclear how they are connected as there is no integral ribbon. The face of the large disc has a central ornate shield with a '+' at the apex and an unclear design below. Around the edge there is a legend starting with a crescent and then possibly reading 'RAE[ ]S[ ]'. The smaller disc on the reverse has '20' slightly off the flan. The field around the smaller disc, on the reverse of the larger disc has a coating of feint pellets. The surface of the seal has oxidised forming a cream colour. It measures 27.82mm long, 26.72mm wide and 4.18mm thick. It weighs 8.9g. Cloth seals were in use between the 14th and 18th centuries (Egan, G. 1989 'Leaden Seals for Textiles – Some Archaeological Evidence Relating to Fabric and Trade' Costume No. 23) as a form of quality control. Larger seals were used in the 17th to 18th century, for example from Colchester (Egan G. 1992 Leaden cloth Seals Datasheet 3 Finds Research Group 700-1700, Figure 11a-c) [5].

WAW-AED541. The portion of the buckle which remains is the apex of the loop and some of the sides. Egan and Pritchard illustrates similar frame(No. 421), but this is not decorated with a face. The face is possibly that of a man with a beard, but otheriwse there is no headwear or clothing visible. The London example is dated to the 14th century. It is made from cast copper alloy. The loop which protrudes from either side of the neck is triangular in section. Each terminal of the loop is broken, but not recently. The reverse of the frame is flat and flush with the protruding head. The object has a dark green shiny patina. It measures 21.6mm long, 19mm wide and weighs 1.88g [6].

WAW-AFDF12. A sub-circular cast copper alloy ring or loop, with a slender sub-pointed oval section. In profile the loop is slightly twisted. The loop has an abraded surface with traces of a mid green patina. It measures 26.13mm long, 24.24mm wide and 1.6mm thick. It weighs 1.5g. Similar rings are illustrated in Margeson's, (1993) Norwich Households; Medieval





Report prepared by Worcestershire HER. Tel 01905 765560 or email archaeology@worcestershire.gov.uk. Information valid for three months from date of production.

and Post Medieval Finds from Norwich Survey Excavations 1971-78. East Anglian Archaeology Report No. 58. Margeson describes them as being suspension rings which were probably multi-functional, including curtain rings. The three excavated from Norwich (No. 522-524) date from the mid 15th to mid 17th century. However the recorded example is possibly not as robust as these, and another function is likely [7].

WAW-C6DA15. Strap Fitting. The object is probably a type of strap guide. It has three integral components, an upper small loop, a connecting block and a lower large loop. The upper small loop is rectangular in plan, with the two upper corners being rounded. The hole in the centre is circular and is 3.93mm wide. The edge of this hole has a small casting sprue, which may suggest the object has not been used particularly often. Below the hole, on the outer and side faces there is a horizontal ridge. The second component, the integral connecting block has moulded decoration. Firstly a narrowed rectangular sectioned block which is seated above a sub-square shaped block which has concave outer and side faces. This portion is seated above the third component of the object, the large loop. The loop is perpendicular to the small upper loop. In profile the loop is an elongated drop shape with a horizontal tip. The outer face of the loop, along the edges, has three scallops on either side as decoration, forming three joined sub-oval shapes. Each oval is decorated with incised decoration consisting of a 'X' within a border which matches the shape of the oval. The reverse face of the loop, connecting black and small upper loop are flat, undecorated and flush with each other. There are obliquely angled file marks on the reverse. The surface of the object has a well developed mid grey patina. It measures 45.37mm long, 7.27mm wide and 9.21mm thick. The object weighs 6.81g. The object is likely to be a type of strap guide, either from a harness or a dress fitting. The date is more uncertain, but may be Medieval rather than Roman. This is suggested by the style of the incised decoration, the scalloped edges and the loop. However, Roman implements, such as toilet instruments have similar small upper loops and connecting integral blocks [8].

WAW-C6EE11. Post Medieval coin: an Irish farthing of Charles II, issued by Armstrong between 1660 and 1661 [9].

WAW-F76B32. A possible fragment a pro forma cast lead cloth seal. The seal is a sub-rectangle in plan with one terminal being abraded and therefore incomplete. In profile the pro forma is tubular and has then been flattened, which is probably intentional. The reverse plate is more incomplete than the upper plate. The upper plate has lettering in high-relief reading 'XXXIIII' within a rectangular beaded border. The reverse is has a possible high-relief design which is very feint and may include a 'J'. The surface of the pro forma has a matte off-white coloured patina. It measures 26.39mm long, 17.69mm wide and 2.13mm thick, weighing 4.7g. Dr. Geoff Egan (Portable Antiquities Scheme Finds Advisor) comments on a previous pro forma (WAW-79D3C6) found in Worcestershire that pro formas were cast with the dimensions ,as required by law, of a particular variety of cloth. 34 is may be the length in yards of the fabric or its weight. When examining the cloth government officials measured and weighed the cloth and checked it conformed to specifications. 'Searched' was stamped in the blank area below the figures, and then the seal was closed and fixed to the textile so it could be seen on the market stall. Egan goes on to comment that the seal dates from the transitional Medieval to Post Medieval period of the late 16th century to c1620, and this is probably the second to be discovered in Worcestershire. Other examples are illustrated in Egan, G. 1995 Lead Cloth Seals and Related Items in the British Museum British Museum Occasional Paper 93, Nos. 117 to 119 [10].

WAW-F794D6. A cast copper alloy pendant or mount which is possibly Early Medieval. The pendant or mount is an inverted sub-drop shape in the shape of a human face. From the back of the upper edge is there is an integral lug with a circular perforation at the apex of the loop. The perforation is slightly sub-circular, possibly due to wear along the upper edge, therefore suggesting it is a pendant rather than a mount. The pendant is domed in profile with a slightly hollow reverse. The head has straight hair depicted by slightly oblique linear grooves. The eyes have a central pellet within a oval frame. The nose is a high-relief sub-rectangle with slightly concave sides and rounded edges. Either the mouth or the moustache is depicted as a transverse ridge. The lower edge of the pendant becomes narrow in profile until it is broken. This break is not too recent. The surface of the mount has a mottled green/brown patina which is slightly abraded. It measures 30.89mm long, 13.81mm wide and 6.99mm thick. It weighs 7.4g. The face is similar in style to that found on other Early Medieval objects, such as a similar object recorded from Surry (SUR-350D51), or the 9th century lead vat recorded from Northamptonshire (WAW-A4D8D4). The function of the object is not certain [11].

WMID1159. An iron nail-like object. The head is sub-circular and slightly domed. The head has been slightly damaged and an edge has become straight. On the reverse there is a single stud in the centre which has a rectangular section and tapers to a point [12].

WMID1160. Fragment of a stoneware which has a salt-glaze. There is a high relief female bust within a circular border. The bust is wearing a cloth hat. The dress which is visible has a high lace neck, and a square collar. The fragment is slightly concave [13].

WMID1333. The arrowhead appears to be incomplete. There has been damage to one edge and the tip of the arrowhead, therefore the arrowhead would have been originally longer and triangular in shape [14].

WMID1832. The tile is slightly curved in profile. The item is only a fragment therefore the complete profile is not visible. At the apex of the curve there is a finial which is a leaning conical. There are traces of glaze on the upper surface of the tile. The fabric is a light orange/brown colour with sandy inclusions [15].





Report prepared by Worcestershire HER. Tel 01905 765560 or email archaeology@worcestershire.gov.uk. Information valid for three months from date of production.

WMID1837. Single loop trapezoidal shaped buckle. The notched edge of the loop is expanded. The three other edges are the same widths and depth. Decoration consists of oblique notches on the edges of the buckle, with the expanded loop have two incised parallel lines forming an internal border. The reverse has four oblique notches on the expanded loop and traces of tinning. On the strap bar there is a trace of iron corrosion suggesting there was an iron pin [16].

WMID2263. Harness Pendant. The body of the pendant is a small quatrefoil which has a high relief square shape in the centre. Protruding from the upper petal is a lug perpendicular to the pendant. This lug has a small hole within which there are traces of iron. The lug is bent forwards slightly. The reverse is plain [17].

WMID4636. Dress Hook. The body of the dress hook is sub-circular with a rectangular loop protruding from the upper edge. Decoration of the body of the object consists of a border of annulets around a central larger annulet. Protruding from the lower edge is a hook which is semi-circular in cross-section and 'U' shaped in profile. The reverse is undecorated [18].

WMID5223. The fabric of the sherd which remains is a grey colour with an ornage exterior surface. The exterior surface is covered with a mid green coloured glaze. The vessel had been mended by lead. There appears to have been two holes in the vessel thereby the lead forms a loop around the sherd. The exteror surface of the lead is an irregular shape and appears to have been shaped by a two fingers because fingerprints are visible. On the interior of the vessel the lead is a relatively narrow band [19].

WMID588. Dress Hook. Triangular shape with a rivet hole in each top corner. The lower third corner has a possible worn zoomorphic head that leads to a hook. The border of the tag has an incised border groove which has perpendicular lines from the incised line to the edge [20].

WMID607. Circular cloth seal. Obverse has [ ] LEMS GO [ ] around the edge with a sword in the centre. The reverse has stars and lozenges around the edge and 2[] in the centre. The seal is two circular discs joined by a narrow band. The centre of the reverse appears to have been cut into a separate circular disc. Could this have been caused by the die? [21].

WMID6091. Medieval Silver Coin [22].

WMID628. Brooch. Only the upper plate remains. The plate is sub-trapezoidal in shape, with a knop on three sides of the plate. There is an elongated trapezoidal platform in the centre of the plate. From this platform an arched strip of copper alloy forms which has a broken edge, but which would have formed the upright of the brooch. On the reverse is a vertical protruding plate which is incomplete [23].

WMID660. Buckle. Narrowed and offset strap bar. Diagonal lines on the upper face as decoration. Part of the pin remains curled around the strap bar [24].

WMID661. Appears to be a rams head and neck. Ornate style. The reverse is straight and a flange it 90° runs across the upper edge. Something has broken off the base of the item. Possibly a mount? [25].

WMID674. Strap Fitting. The lower plate is sub-circular with four rivets in each corner. The upper plate is also sub-circular, however there is an oval shaped openwork at one end, leaving a small gap on the edge. On the upper plate there is incised decoration which appears to be two leaves creating a 'V' with a fleur-de-lis at the centre base. At this base there is a further rectangular shape which the lower plate lacks. This rectangular shape is moulded with two rows of four circular indentations. Two outer indentations are openwork, but maybe too small for rivets. Between the lower and upper plate there are traces of leather [26].

WMID675. Seal Matrix. Oval base. Hexagonal stem terminating in a trefoil loop. The device is a bird, like an heraldic eagle [27].

WMID676. Two long-cross hammered coins, both folded in half and interlocked with each other, forming a flat conical shape. One is a York penny, the other a Durham mint. Both Edward I [28].

#### Sources

- (1) Internet Site: British Museum. 2007. Portable Antiquities Scheme.. The British SWR9225 Museum. WAW-739F07 http://www.findsdatabase.org.uk
- (2) Internet Site: British Museum. 2007. Portable Antiquities Scheme.. The British SWR9225 Museum. WAW-89BDE3 <a href="http://www.findsdatabase.org.uk">http://www.findsdatabase.org.uk</a>





Report prepared by Worcestershire HER. Tel 01905 765560 or email archaeology@worcestershire.gov.uk. Information valid for three months from date of production.

- (3) Internet Site: British Museum. 2007. Portable Antiquities Scheme.. The British SWR9225 Museum. WAW-969902 <a href="http://www.findsdatabase.org.uk">http://www.findsdatabase.org.uk</a>
- (4) Internet Site: British Museum. 2007. Portable Antiquities Scheme.. The British SWR9225 Museum. WAW-A9F8D5 <a href="http://www.findsdatabase.org.uk">http://www.findsdatabase.org.uk</a>
- (5) Internet Site: British Museum. 2007. Portable Antiquities Scheme.. The British SWR9225 Museum. WAW-AE3AA5 <a href="http://www.findsdatabase.org.uk">http://www.findsdatabase.org.uk</a>
- (6) Internet Site: British Museum. 2007. Portable Antiquities Scheme.. The British SWR9225 Museum. WAW-AED541 http://www.findsdatabase.org.uk
- (7) Internet Site: British Museum. 2007. Portable Antiquities Scheme.. The British SWR9225 Museum. WAW-AFDF12 <a href="http://www.findsdatabase.org.uk">http://www.findsdatabase.org.uk</a>
- (8) Internet Site: British Museum. 2007. Portable Antiquities Scheme.. The British SWR9225 Museum. WAW-C6DA15 http://www.findsdatabase.org.uk
- (9) Internet Site: British Museum. 2007. Portable Antiquities Scheme.. The British SWR9225 Museum. WAW-C6EE11 <a href="http://www.findsdatabase.org.uk">http://www.findsdatabase.org.uk</a>
- (10) Internet Site: British Museum. 2007. Portable Antiquities Scheme.. The British SWR9225 Museum. WAW-F76B32 <a href="http://www.findsdatabase.org.uk">http://www.findsdatabase.org.uk</a>
- (11) Internet Site: British Museum. 2007. Portable Antiquities Scheme.. The British SWR9225 Museum. WAW-F794D6 <a href="http://www.findsdatabase.org.uk">http://www.findsdatabase.org.uk</a>
- (12) Internet Site: British Museum. 2007. Portable Antiquities Scheme.. The British SWR9225 Museum. WMID1159 http://www.findsdatabase.org.uk
- (13) Internet Site: British Museum. 2007. Portable Antiquities Scheme.. The British SWR9225 Museum. WMID1160 http://www.findsdatabase.org.uk
- (14) Internet Site: British Museum. 2007. Portable Antiquities Scheme.. The British SWR9225 Museum. WMID1333 <a href="http://www.findsdatabase.org.uk">http://www.findsdatabase.org.uk</a>
- (15) Internet Site: British Museum. 2007. Portable Antiquities Scheme.. The British SWR9225 Museum. WMID1832 <a href="http://www.findsdatabase.org.uk">http://www.findsdatabase.org.uk</a>
- (16) Internet Site: British Museum. 2007. Portable Antiquities Scheme.. The British SWR9225 Museum. WMID1837 http://www.findsdatabase.org.uk
- (17) Internet Site: British Museum. 2007. Portable Antiquities Scheme.. The British SWR9225 Museum. WMID2263 <a href="http://www.findsdatabase.org.uk">http://www.findsdatabase.org.uk</a>



Report prepared by Worcestershire HER. Tel 01905 765560 or email archaeology@worcestershire.gov.uk. Information valid for three months from date of production.

- (18) Internet Site: British Museum. 2007. Portable Antiquities Scheme.. The British SWR9225 Museum. WMID4636 http://www.findsdatabase.org.uk
- (19) Internet Site: British Museum. 2007. Portable Antiquities Scheme.. The British SWR9225 Museum. WMID5223 http://www.findsdatabase.org.uk
- (20) Internet Site: British Museum. 2007. Portable Antiquities Scheme.. The British SWR9225 Museum. WMID588 http://www.findsdatabase.org.uk
- (21) Internet Site: British Museum. 2007. Portable Antiquities Scheme.. The British SWR9225 Museum. WMID607 http://www.findsdatabase.org.uk
- (22) Internet Site: British Museum. 2007. Portable Antiquities Scheme.. The British SWR9225 Museum. WMID6091 <a href="http://www.findsdatabase.org.uk">http://www.findsdatabase.org.uk</a>
- (23) Internet Site: British Museum. 2007. Portable Antiquities Scheme.. The British SWR9225 Museum. WMID628 <a href="http://www.findsdatabase.org.uk">http://www.findsdatabase.org.uk</a>
- (24) Internet Site: British Museum. 2007. Portable Antiquities Scheme.. The British SWR9225 Museum. WMID660 <a href="http://www.findsdatabase.org.uk">http://www.findsdatabase.org.uk</a>
- (25) Internet Site: British Museum. 2007. Portable Antiquities Scheme.. The British SWR9225 Museum. WMID661 <a href="http://www.findsdatabase.org.uk">http://www.findsdatabase.org.uk</a>
- (26) Internet Site: British Museum. 2007. Portable Antiquities Scheme.. The British SWR9225 Museum. WMID674 <a href="http://www.findsdatabase.org.uk">http://www.findsdatabase.org.uk</a>
- (27) Internet Site: British Museum. 2007. Portable Antiquities Scheme.. The British SWR9225 Museum. WMID675 http://www.findsdatabase.org.uk
- (28) Internet Site: British Museum. 2007. Portable Antiquities Scheme.. The British SWR9225 Museum. WMID676 http://www.findsdatabase.org.uk

#### Location

**National Grid Reference** 

SP 0374 4338 Sheet No. SP04SW

**Administrative Areas** 

Civil Parish Evesham, Wychavon, Worcestershire

Associated Designations - None Recorded

Associated Historic Landscape Character Records - None Recorded

**Related Monuments - None Recorded** 





Report prepared by Worcestershire HER. Tel 01905 765560 or email archaeology@worcestershire.gov.uk. Information valid for three months from date of production.

Associated	Finds	
FWR10597	COIN (1) (ROMAN 1ST CENTURY AD to 3RD CENTURY AD - 43 AD to 260 AD)	COPPER ALLOY
FWR10598	UNIDENTIFIED OBJECT (1) (13TH CENTURY AD to 14TH CENTURY AD - 1225 AD to 1400 AD)	LEAD
FWR10599	UNIDENTIFIED OBJECT (1) (15TH CENTURY AD to 17TH CENTURY AD - 1500 AD to 1700 AD)	LEAD
FWR10600	COIN (1) (13TH CENTURY AD to 14TH CENTURY AD - 1272 AD to 1377 AD)	SILVER
FWR10601	UNIDENTIFIED OBJECT (1) (16TH CENTURY AD to 18TH CENTURY AD - 1600 AD to 1800 AD)	LEAD
FWR10602	UNIDENTIFIED OBJECT (1) (13TH CENTURY AD to 14TH CENTURY AD - 1300 AD to 1400 AD)	COPPER ALLOY
FWR10603	UNIDENTIFIED OBJECT (1) (15TH CENTURY AD to 17TH CENTURY AD - 1450 AD to 1700 AD)	COPPER ALLOY
FWR10604	UNIDENTIFIED OBJECT (1) (ROMAN 1ST CENTURY AD to 15TH CENTURY AD - 43 AD to 1500 AD)	COPPER ALLOY
FWR10605	COIN (1) (17TH CENTURY AD - 1660 AD to 1661 AD)	SILVER
FWR10606	UNIDENTIFIED OBJECT (1) (16TH CENTURY AD to 17TH CENTURY AD - 1575 AD to 1620 AD)	LEAD
FWR10607	UNIDENTIFIED OBJECT (1) (EARLY MEDIEVAL - 411 AD to 1065 AD)	COPPER ALLOY
FWR10608	UNIDENTIFIED OBJECT (1) (POST MEDIEVAL to 20TH CENTURY AD - 1540 AD to 1901 AD)	IRON
FWR10609	Pottery (1) (POST MEDIEVAL to 20TH CENTURY AD - 1540 AD to 1901 AD)	CLAY
FWR10610	LITHIC IMPLEMENT (1) (BRONZE AGE - 2350 BC to 801 BC)	FLINT
	ROOF TILE (1) (MEDIEVAL - 1066 AD to 1539 AD)	CERAMIC
	UNIDENTIFIED OBJECT (1) (MEDIEVAL - 1066 AD to 1539 AD)	COPPER ALLOY
	UNIDENTIFIED OBJECT (1) (MEDIEVAL - 1066 AD to 1539 AD)	COPPER ALLOY
	UNIDENTIFIED OBJECT (1) (POST MEDIEVAL to 20TH CENTURY AD - 1540 AD to 1901 AD)	COPPER ALLOY
	Pottery (1) (MEDIEVAL - 1066 AD to 1539 AD)	CLAY
	UNIDENTIFIED OBJECT (1) (POST ROMAN to PRE CONQUEST - 700 AD to 900 AD)	SILVER
	UNIDENTIFIED OBJECT (1) (POST MEDIEVAL to 20TH CENTURY AD - 1540 AD to 1901 AD)	LEAD
	COIN (1) (MEDIEVAL - 1066 AD to 1539 AD)	SILVER
FWR10619	UNIDENTIFIED OBJECT (1) (EARLY MEDIEVAL - 411 AD to 1065 AD)	COPPER ALLOY
FWR10620	UNIDENTIFIED OBJECT (1) (12TH CENTURY AD to 14TH CENTURY AD - 1200 AD to 1375 AD)	COPPER ALLOY
FWR10621	UNIDENTIFIED OBJECT (1) (POST MEDIEVAL to 20TH CENTURY AD - 1540 AD to 1901 AD)	COPPER ALLOY
	UNIDENTIFIED OBJECT (1) (MEDIEVAL - 1066 AD to 1539 AD)	COPPER ALLOY
	UNIDENTIFIED OBJECT (1) (12TH CENTURY AD to 14TH CENTURY AD - 1200 AD to 1400 AD)	COPPER ALLOY
FWR10624	COIN (1) (12TH CENTURY AD to 14TH CENTURY AD - 1200 AD to 1400 AD)	COPPER ALLOY
FWR10625	COIN (1) (13TH CENTURY AD to 14TH CENTURY AD - 1272 AD to 1307 AD)	SILVER





Report prepared by Worcestershire HER. Tel 01905 765560 or email archaeology@worcestershire.gov.uk. Information valid for three months from date of production.

#### WSM39379 **HER Number**



Report prepared by Worcestershire HER. Tel 01905 765560 or email archaeology@worcestershire.gov.uk. Information valid for three months from date of production.

**HER Number** Site Name **Record Type** 

WSM39379 General Information for the Parish of Evesham General Parish Info

### **Monument Types and Dates**

EVENT (MEDIEVAL - 1066 AD to 1539 AD)

RIDGE AND FURROW (LATE 11TH CENTURY AD to 19TH CENTURY AD - 1066 AD to 1900 AD)

Evidence **EARTHWORK** 

EVENT (POST MEDIEVAL - 1540 AD to 1900 AD)

### Description

Material.[1]

Material in the Mick Aston Archive. This material has yet to be studied.[2]

Ridge and furrow survey carried out in 2000.[3] [4]

A Short Account of the History and Antiquities of Evesham. [5]

Article on the Evesham Map of the World. [6]

The Book of Evesham. [7]

Pamphlet on the Local Plan from the 1980s (housing development and construction of the bypass). [8]

Anglo-Saxon Evesham. [9]

#### **Sources**

Bibliographic reference: Tindall, W. 1794. The history and antiquities of the SWR4396 (1\*)Abbey and Borough of Evesham: compiled chiefly from manuscripts. In the British Museum. Publisher: Longman.

(2\*)Bibliographic reference: Aston, Mick. Late 1960's. Notes and Comments in SWR5438 the Mick Aston Archive relating to the Parish of Evesham. Mick Aston Archive.

(3\*)Record card: Jerram, T.. 2000. Ridge and Furrow Survey: Ward of Bengeworth . .

SWR4305

(4) Digital archive: White, P... Ridge and Furrow Survey Database. WHEAS. SWR4316

Bibliographic reference: Rudge, E J. 1820. A Short Account of the History and SWR16534 (5)Antiquities of Evesham. J. Agg, Evesham.

Article in monograph: Barber Peter. 1995. The Evesham World Map: A Late SWR16536 Medieval English View of God and the World. Imago Mundi.

(7) Bibliographic reference: Cox Benjemin G. 1977. The Book of Evesham. The SWR16537 Story of the Towns Past. Barracuda Book Limited.

(8\*) Unpublished document: Wychavon District Council. 1980s. Evesham Vale in SWR16541 the 80s. Wychavon District Council.



Report prepared by Worcestershire HER. Tel 01905 765560 or email archaeology@worcestershire.gov.uk. Information valid for three months from date of production.

(9\*) Unpublished document: Hemingway J A. Unknown. Anglo-Saxon Evesham. SWR16542 Unknown.

Location

**National Grid Reference** 

SP 0374 4338 Sheet No. SP04SW

**Administrative Areas** 

Civil Parish Evesham, Wychavon, Worcestershire

Associated Designations - None Recorded

Associated Historic Landscape Character Records - None Recorded

**Related Monuments - None Recorded** 

Finds recorded in associated Event records

**Associated Events/Activities - None Recorded** 



Report prepared by Worcestershire HER. Tel 01905 765560 or email archaeology@worcestershire.gov.uk. Information valid for three months from date of production.

HER Number Site Name Record Type

**WSM39809** Parish of Badsey - Photographs of the Parish General Parish Info

**Monument Types and Dates** 

**Description** 

Collection of non-aerial photographs for the parish of Badsey.[1]

Sources

(1\*) Index: . 2008. The Badsey Society Photographic Survey 1968. . SWR9792

Location

**National Grid Reference** 

SP 0778 4302 Sheet No. SP04SE

**Administrative Areas** 

Civil Parish Badsey, Wychavon, Worcestershire

**Associated Designations - None Recorded** 

Associated Historic Landscape Character Records - None Recorded

**Related Monuments - None Recorded** 

Finds recorded in associated Event records

**Associated Events/Activities - None Recorded** 





Report prepared by Worcestershire HER. Tel 01905 765560 or email archaeology@worcestershire.gov.uk. Information valid for three months from date of production.

HER Number Site Name Record Type

WSM39824 Farm Buildings, Manor House, Aldington Building

**Monument Types and Dates** 

STABLE (18TH CENTURY AD to 21ST CENTURY AD - 1701 AD to 2050 AD)

Evidence CARTOGRAPHIC EVIDENCE

Evidence EXTANT BUILDING

Main building SLATE

material

Main building STONE

material

Cow Shed (19TH CENTURY AD to 21ST CENTURY AD - 1801 AD to 2050 AD)

Evidence CARTOGRAPHIC EVIDENCE

Evidence EXTANT BUILDING

Main building SLATE

material

Main building

STONE

material

### Description

Range of single and two storey stone farm buildings of 18th century date, with 19th and 20th century modifications. Recorded on 1808 Inclosure award plan and 1st Edition OS Map. Photographs available as part of 1960s Badsey Photographic survey. [1] [2] [4]

Historic building recording undertaken (The Forge and Grace's Barn) by 110 Archaeology 2010 prior to conversion to residential accomodation. Grace's Barn was originally divided into four bays and clearly designed as stables. doors opposite the west and east gave access for horse to Mill Lane. The eastern bay retains its origianl stone paving. More recntly, part of the western bay was partitioned off by a breeze block wall to form a garage for an adjacent property. The Forge was originally two storeys high and the quality of its construction suggests that the stone came from Evesham Abbey (after dissolution). The remains of finely cut limestone mangers were discovered along the west and east walls and these suggest that this building was actually a cow shed, with the firt floor used for hay or fodder storage. The removal of the first floor and insertion of a large doorway reflect changes to farming practices in the later 19th/early 20th century. [3]

### Sources

(1\*) Index: . 2008. The Badsey Society Photographic Survey 1968. . SWR9792

(2) Map: Ordnance Survey. 2003. Digital 1st Edition OS Map (Original SWR9303

scale:25"(1:2500)). Landmark Digital .

(3\*) Unpublished document: Cook, S. and Atherton, J. 2010. Historic building SWR12601 recording at Aldington Manor Farm Buildings. 110 Archaeology.

(4) Map: Jenkins, Marion. 2000. Transcription of Aldington Inclosure Map of SWR8943

1808. Worcestershire Record Office.

### Location

**National Grid Reference** 

SP 0648 4407 Sheet No. SP04SE

**Administrative Areas** 

Civil Parish Aldington, Wychavon, Worcestershire





Report prepared by Worcestershire HER. Tel 01905 765560 or email archaeology@worcestershire.gov.uk. Information valid for three months from date of production.

### **Associated Designations - None Recorded**

### **Associated Historic Landscape Character Records - None Recorded**

**Related Monuments - None Recorded** 

### Finds recorded in associated Event records

### **Associated Events/Activities**

Building Recording in 2010, Graces Barn and Forge, Mill Lane (Event - Survey. Ref: WSM42432)



Report prepared by Worcestershire HER. Tel 01905 765560 or email archaeology@worcestershire.gov.uk. Information valid for three months from date of production.

HER Number Site Name Record Type

WSM41584 General Information for Parish of Aldington General Parish Info

**Monument Types and Dates** 

EVENT (MEDIEVAL - 1066 AD to 1539 AD)

RIDGE AND FURROW (LATE 11TH CENTURY AD to 19TH CENTURY AD - 1066 AD to 1900 AD)

Evidence EARTHWORK

Description

Material in Mick Aston Archive.[1]

Ridge and furrow survey carried out in 2002.[2][3]

**Sources** 

(1\*) Bibliographic reference: Aston, Mick. 1960's. Notes and Comments from the SWR5370

Mick Aston Archive. Mick Aston Archive.

(2\*) Record card: Jerram, T.. 2002. Ridge and Furrow Survey: Aldington. . SWR4298

(3) Digital archive: White, P... Ridge and Furrow Survey Database. WHEAS. SWR4316

Location

**National Grid Reference** 

SP 0581 4447 Sheet No. SP04SE

**Administrative Areas** 

Civil Parish Aldington, Wychavon, Worcestershire

Associated Designations - None Recorded

**Associated Historic Landscape Character Records - None Recorded** 

**Related Monuments - None Recorded** 

Finds recorded in associated Event records

Associated Events/Activities - None Recorded





Report prepared by Worcestershire HER. Tel 01905 765560 or email archaeology@worcestershire.gov.uk. Information valid for three months from date of production.

HER Number Site Name Record Type

WSM45246 Aldington Baptist Chapel, Aldington Building

### **Monument Types and Dates**

HOUSE (20TH CENTURY AD to 21ST CENTURY AD - 1970 AD to 2050 AD)

Evidence PHOTOGRAPHIC EVIDENCE

**BRICK** 

Main Building

Material

Material

Main Building TILE

Material

(Former Type) BAPTIST CHAPEL (19TH CENTURY AD to 20TH CENTURY AD - 1880 AD to 1970 AD)

Evidence CARTOGRAPHIC EVIDENCE Evidence DOCUMENTARY EVIDENCE

Evidence EXTANT BUILDING

### Description

This was a small rented building, formerly used for farming purposes, and has belonged for several generations to the Byrd family of Aldington. It seems that it was first opened as a Sunday School, not tied to any stated denomination (although the Byrds were Baptists), and that everyone was welcome. The earliest known record is the Sunday school minute book of 1888, which starts off by saying that the Sunday School had been flourishing for some years but that no records has been kept. It also records that in 1888 there were 90-100 children attending, with 11 teachers. One must assume that conditions were very cramped or that some of the classes were held outdoors, whichwould oftne have been the case in the summer months. In the 20th century the building was used by various denominations for adult services, but the Sunday School records continue until 1929. The late William Hartwell of Northwick Road, Evesham, was employed for many years by Burlinghams of Evesham, took a keen interest in the work at Aldington, and it is generally understood that adult services continued at the chapel at irregular times until the 1970s. Services were usually on Sunday evenings and mid-week for adults. Chidren had a Sunday afternoon service. The furniture was removed in the 1970s in the belief that demolition was imminent. The hand carved pulpit is in Bretforton chapel, and the building is now a private dwelling. [1] [3]

At the entrance to the lane, on the eastern side, Ivy House, dating back to about the 18th century, was situated, together with farm buildings and a pair of old cottages; they were, until the late 19th century, the only development along this road. In the 1870s, a chapel was erected just past the farm buildings, and a pair of semi-detached cottages. Ivy House and the farm buildings were demolished about 1970 to make way for the development of a cul-de-sac known as The Hop Gardens, but the cottages, called Ivy Cottages, survived (one half being given the address of Chapel Lane, the other half being given the address of The Hop Gardens). The former chapel was converted into residential accommodation in 1981 and, in the 1990s, two detached residences, Ivy House and Ivy Farm House (named after the house which had been pulled down) were built to the north of the original site [2]

#### **Sources**

(1) Bibliographic reference: Cox, G B. 1982. Chapels and Meeting Houses in the SWR20022 Vale of Evesham. Vale Evesham Historical Research Papers.

(2) Internet Site: Badsey Society. The Badsey Society: Enclosure Map Project. SWR20029

http://www.badsey.net/enclosure/index.htm

(3) Map: Google. 2010. Google Street View. Google Street View. SWR1718

http://maps.google.co.uk/maps?hl=en&tab=wl

### Location

**National Grid Reference** 

SP 0646 4414 Sheet No. SP04SE

**Administrative Areas** 

Civil Parish Aldington, Wychavon, Worcestershire





Report prepared by Worcestershire HER. Tel 01905 765560 or email archaeology@worcestershire.gov.uk. Information valid for three months from date of production.

**Associated Designations - None Recorded** 

**Associated Historic Landscape Character Records - None Recorded** 

**Related Monuments - None Recorded** 

Finds recorded in associated Event records

**Associated Events/Activities - None Recorded** 



Report prepared by Worcestershire HER. Tel 01905 765560 or email archaeology@worcestershire.gov.uk. Information valid for three months from date of production.

HER Number Site Name Record Type

WSM45972 General information for the Parish of Offenham General Parish Info

**Monument Types and Dates** 

### Description

See sources [1][2][3][4][5]

#### Sources

(1) Bibliographic reference: William Page. 1906. A History of the County of Worcestershire. II. Victoria County History. p90-2, 113-6, 121, 305-6, 333, 347, 355, 360, 382, 409

http://www.british-history.ac.uk/catalogue.asp?gid=37

(2) Bibliographic reference: Pevsner, N. 1968. The Buildings of England: SWR7192 Worcestershire. The Buildings of England. p228

- (3) Bibliographic reference: Doubleday H Arthur. 1901. A History of the County of SWR2286 Worcestershire, Volume 1. Victoria County History. p181, 193, 219 http://www.british-history.ac.uk/catalogue.asp?qid=37
- (4\*) Bibliographic reference: Page, W. 1924. A History of the County of Worcestershire; Volume IV. Victoria County History. p466, 540 <a href="http://www.british-history.ac.uk/source.aspx?pubid=302">http://www.british-history.ac.uk/source.aspx?pubid=302</a>
- (5) Bibliographic reference: Nash, T.. 1799. History of Worcestershire Volume 2. SWR12116 p202-3

### Location

**National Grid Reference** 

SP 0606 4603 Sheet No. SP04NE

**Administrative Areas** 

Civil Parish Offenham, Wychavon, Worcestershire

Associated Designations - None Recorded

Associated Historic Landscape Character Records - None Recorded

**Related Monuments - None Recorded** 

Finds recorded in associated Event records

**Associated Events/Activities - None Recorded** 





Report prepared by Worcestershire HER. Tel 01905 765560 or email archaeology@worcestershire.gov.uk. Information valid for three months from date of production.

HER Number Site Name Record Type

WSM46156 Buried surfaces to north and south of building at Monument

Manor Court, Mill Lane, Aldington

### **Monument Types and Dates**

SURFACE (18TH CENTURY AD - 1701 AD? to 1800 AD?)

Evidence SUB SURFACE DEPOSIT

Main Building

LIAS

Material

Main Building

STONE

Material

### Description

Surfaces identified during evaluation on land to rear of Manor Court, Mill Lane, Aldington. Intepreted as trackways and dated to 18th century by a single sherd of pottery. The surface in the northern trench was made of stones with worn surfaces and rounded edges, the edge of the surface was also visible in the trench. In the trenches to the south of the building two further surfaces were identified. The first comprised two layers of roughly laid stone with some wear to the surfaces of the stones. The second partially overlay the first and was made up of similarly sized stones of Lias and was less compact. There was no trace of wheel ruts on either surface.[1]

Surfaces interpreted as trackways in evaluation report although yard surfaces could be equally as likely around buildings. Dates are conjectural. No trackways shown on Aldington Inclosure map (1808).[2]

### **Sources**

(1\*) Unpublished document: Cook, S.. 2011. Land to the Rear of Manor Court, Mill SWR20312 Lane, Aldington, Worcs. Archaeological Evaluation. 110 Archaeology.

(2) Personal Comment: Noke, M.. 2008 onwards. Personal comment on updating/creating HER record. . Comment in 2011

(3) Digital archive: Noke, M. Crowther, S.. 2005 onwards. Combined GIS shapefile for digitised inclosure maps and database records in Worcestershire.. Worcestershire Historic Environment and Archaeology Service.

SWR20311

### Location

### **National Grid Reference**

SP 0648 4402 Sheet No. SP04SE

**Administrative Areas** 

Civil Parish Aldington, Wychavon, Worcestershire

### Associated Designations - None Recorded

Associated Historic Landscape Character Records - None Recorded

**Related Monuments - None Recorded** 

Finds recorded in associated Event records

**Associated Events/Activities** 





Report prepared by Worcestershire HER. Tel 01905 765560 or email archaeology@worcestershire.gov.uk. Information valid for three months from date of production.

Evaluation in 2011 on land to the rear of Aldington House, Aldington (Event - Intervention. Ref: WSM45788)



Report prepared by Worcestershire HER. Tel 01905 765560 or email archaeology@worcestershire.gov.uk. Information valid for three months from date of production.

HER Number Site Name Record Type

WSM48276 East Range (Millstone Cottage), Aldington Manor, Building

Aldington

### **Monument Types and Dates**

HOUSE (18TH CENTURY AD to 21ST CENTURY AD - 1754 AD to 2050 AD)

Covering Building TILE

Material

Evidence EXTANT BUILDING

Main Building

LIMESTONE

Material

#### Description

The East Range (Millstone Cottage) consists of a single storey open-shed dated in centre of back (east wall) 1754, built of coursed Lias-rubble with limestone dressings. Two 19th century (brick) loose boxes to the north, presently a garage. Transverse-gables over large opening to south destroyed during construction in 1970s of the existing one-and-a-half storey dwelling (Millstone Cottage) with east gable, and single-storey extension in angle with barn to the south-west. A historic building recording survey undertaken by 110 Archaeology, took place in June and July 2012 of the farm buildings belonging to Aldington Manor (Manor Court) and included the 'Triple Barn' and the east range, which is mostly formed by the 18th century Millstone Cottage. During the 19th century a corn mill, house and other buildings had formed part of the building range. During the survey remains of a medieval barn with at least eight bays was discovered and this tied in well with the documented date of late 14th century as the building of the Grange by Abbot Roger Zatton of Evesham in the late 14th century, and timbers from this structure appear to have been re-used when the barns were remodelled in the 18th century. [1]

The Manor House and Aldington Court, Aldington. Partially extant 17th century listed farmstead with unconverted buildings. Loose courtyard with L-plan range plus detached buildings to the third side of the yard. Additional, prominent detached elements to the main plan, including a smaller secondary yard. The farmhouse is attached to the agricultural range. There has been a partial loss (less than 50%) of traditional buildings. Located within or in association to a village. Large modern sheds are located to the side of the site. [2][3]

West Midlands Farmsteads and Landscapes Project Regional Statement [4]

Worcestershire Farmsteads Guidance: Part 1 Farmsteads Assessment Framework and Part 2 Worcestershire Farmsteads Character Statement [5][6]

Farmhouse: 17th century. Ashlar and stucco on stone, slate roof. Working building(s): 17th century. Coursed rubble, tile roof. Aldington Court appears to have become the service wing of the Manor House when the latter was constructed. Remodelled in the 19th century [7]

### Sources

- (1) Unpublished document: Cook. S & Atherton. J. 2012. Aldington Manor Farm SWR21778 Buildings Triple Barn and East Range, Mill Lane, Aldington. 110 Archaeology.
- (2) Digital archive: Gough, E. 2006. Worcestershire Historic Farmsteads and Landscapes Project - GIS Layer. Worcestershire Historic Environment and Archaeolog.
- (3) Bibliographic reference: Hathaway, E, Lake, J and A, Mindykowski. 2012. SWR22519 Worcestershire Historic Farmsteads Characterisation Project (The West Midlands Farmsteads and Landscapes Project).
- (4) Bibliographic reference: Lake, J and B, Edwards. 2010. West Midlands SWR22520 Farmsteads and Landscapes Project Regional Statement.



Report prepared by Worcestershire HER. Tel 01905 765560 or email archaeology@worcestershire.gov.uk. Information valid for three months from date of production.

(5) Bibliographic reference: Lake, J, Hathaway, E, Mindykowski, A and Robson Glyde, S. 2014. Worcestershire Farmsteads Guidance: Part 1 Farmsteads Assessment Framework.

SWR22523

- (6) Bibliographic reference: Lake, J, Mindykowski, A and Robson Glyde, S. 2014. SWR22524 Worcestershire Farmsteads Guidance: Part 2 Worcestershire Farmsteads Character Statement
- (7) Personal Comment: Hathaway, E. 2007 2013. Worcestershire Historic Farmsteads and Landscapes Project Personal Comments.

SWR22517

#### Location

### **National Grid Reference**

SP 0650 4405 Sheet No. SP04SE

**Administrative Areas - None recorded** 

**Associated Designations - None Recorded** 

Associated Historic Landscape Character Records - None Recorded

**Related Monuments - None Recorded** 

### Finds recorded in associated Event records

### **Associated Events/Activities**

Building Recording of Millstone Cottage (East range), Aldington Manor in 2012 (Event - Survey. Ref: WSM46081)





Report prepared by Worcestershire HER. Tel 01905 765560 or email archaeology@worcestershire.gov.uk. Information valid for three months from date of production.

HER Number Site Name Record Type

**WSM50915** Site of Outfarm north east of Aldington Lodge, Monument

Aldington

### **Monument Types and Dates**

OUTFARM (19TH CENTURY AD to Unknown - 1801 AD)

### Description

Site of Outfarm north east of Aldington Lodge, Aldington. Demolished 19th century (?) unlisted outfarm. Regular courtyard of U-plan. Additional, prominent detached elements to the main plan. Isolated location. [1][2]

West Midlands Farmsteads and Landscapes Project Regional Statement [3]

Worcestershire Farmsteads Guidance: Part 1 Farmsteads Assessment Framework and Part 2 Worcestershire Farmsteads Character Statement [4][5]

Working building(s): 19th century (?) [6]

#### Sources

(1) Digital archive: Gough, E. 2006. Worcestershire Historic Farmsteads and Landscapes Project - GIS Layer. Worcestershire Historic Environment and Archaeolog. PRN3386

(2) Bibliographic reference: Hathaway, E, Lake, J and A, Mindykowski. 2012. SWR22519 Worcestershire Historic Farmsteads Characterisation Project (The West Midlands Farmsteads and Landscapes Project).

(3) Bibliographic reference: Lake, J and B, Edwards. 2010. West Midlands SWR22520 Farmsteads and Landscapes Project Regional Statement.

(4) Bibliographic reference: Lake, J, Hathaway, E, Mindykowski, A and Robson SWR22523 Glyde, S. 2014. Worcestershire Farmsteads Guidance: Part 1 Farmsteads Assessment Framework.

(5) Bibliographic reference: Lake, J, Mindykowski, A and Robson Glyde, S. 2014. SWR22524 Worcestershire Farmsteads Guidance: Part 2 Worcestershire Farmsteads Character Statement.

(6) Personal Comment: Hathaway, E. 2007 - 2013. Worcestershire Historic SWR22517 Farmsteads and Landscapes Project - Personal Comments.

### Location

National Grid Reference - Not recorded

### Administrative Areas

Civil Parish Aldington, Wychavon, Worcestershire

**Associated Designations - None Recorded** 

Associated Historic Landscape Character Records - None Recorded





Report prepared by Worcestershire HER. Tel 01905 765560 or email archaeology@worcestershire.gov.uk. Information valid for three months from date of production.

### **Related Monuments**

WSM58565 Site of Outfarm north east of Aldington Lodge, Hierarchical

Aldington

### Finds recorded in associated Event records

### **Associated Events/Activities**

The Historic Buildings of Worcestershire and Historic Farmstead Characterisation Project (Event - Survey. Ref: WSM43249)



Report prepared by Worcestershire HER. Tel 01905 765560 or email archaeology@worcestershire.gov.uk. Information valid for three months from date of production.

HER Number Site Name Record Type

WSM51166 Field Barn south west of Boulton's Farm, Aldington Building

### **Monument Types and Dates**

OUTFARM (19TH CENTURY AD to Unknown - 1801 AD)

### Description

Field Barn south west of Boulton's Farm, Aldington. Redeveloped 19th century (?) unlisted outfarm. Uncertain or unknown plan. Isolated location. Large modern sheds are located on the site. [1][2]

West Midlands Farmsteads and Landscapes Project Regional Statement [3]

Worcestershire Farmsteads Guidance: Part 1 Farmsteads Assessment Framework and Part 2 Worcestershire Farmsteads Character Statement [4][5]

Working building(s): 19th century (?) [6]

#### **Sources**

- (1) Digital archive: Gough, E. 2006. Worcestershire Historic Farmsteads and Landscapes Project GIS Layer. Worcestershire Historic Environment and Archaeolog. PRN4225
- (2) Bibliographic reference: Hathaway, E, Lake, J and A, Mindykowski. 2012. SWR22519 Worcestershire Historic Farmsteads Characterisation Project (The West Midlands Farmsteads and Landscapes Project).
- (3) Bibliographic reference: Lake, J and B, Edwards. 2010. West Midlands SWR22520 Farmsteads and Landscapes Project Regional Statement.
- (4) Bibliographic reference: Lake, J, Hathaway, E, Mindykowski, A and Robson SWR22523 Glyde, S. 2014. Worcestershire Farmsteads Guidance: Part 1 Farmsteads Assessment Framework.
- (5) Bibliographic reference: Lake, J, Mindykowski, A and Robson Glyde, S. 2014. SWR22524 Worcestershire Farmsteads Guidance: Part 2 Worcestershire Farmsteads Character Statement.
- (6) Personal Comment: Hathaway, E. 2007 2013. Worcestershire Historic SWR22517 Farmsteads and Landscapes Project Personal Comments.

#### Location

National Grid Reference - Not recorded

### **Administrative Areas**

Civil Parish Aldington, Wychavon, Worcestershire

Associated Designations - None Recorded

Associated Historic Landscape Character Records - None Recorded

### **Related Monuments**





Report prepared by Worcestershire HER. Tel 01905 765560 or email archaeology@worcestershire.gov.uk. Information valid for three months from date of production.

WSM58816 Field Barn south west of Boulton's Farm,

Aldington

Hierarchical

### Finds recorded in associated Event records

### **Associated Events/Activities**

The Historic Buildings of Worcestershire and Historic Farmstead Characterisation Project (Event - Survey. Ref: WSM43249)



Report prepared by Worcestershire HER. Tel 01905 765560 or email archaeology@worcestershire.gov.uk. Information valid for three months from date of production.

HER Number Site Name Record Type

WSM51725 Totterdown (Parks Farm), Aldington Building

### **Monument Types and Dates**

FARMSTEAD (19TH CENTURY AD to 21ST CENTURY AD - 1801 AD to 2050 AD)

### Description

Totterdown (Parks Farm), Aldington. Partially extant 19th century (?) unlisted farmstead with converted buildings. Regular courtyard of F-plan. Additional, prominent detached elements to the main plan, including a smaller secondary yard. The farmhouse is detached and set away from the yard. There has been significant loss (greater than 50%) of traditional buildings. Located within or in association to a park. Large modern sheds are located on the site. [1][2]

West Midlands Farmsteads and Landscapes Project Regional Statement [3]

Worcestershire Farmsteads Guidance: Part 1 Farmsteads Assessment Framework and Part 2 Worcestershire Farmsteads Character Statement [4][5]

Farmhouse: 19th century (?) Working building(s): 19th century (?) Two, interconnected yards, detached, additional yard to the east. Possible small yard, north west of the house [6]

### **Sources**

(1)	Digital archive: Gough, E. 2006. Worcestershire Historic Farmsteads and	SWR9231
	Landscapes Project - GIS Layer. Worcestershire Historic Environment and	
	Archaeolog. PRN173	

- (2) Bibliographic reference: Hathaway, E, Lake, J and A, Mindykowski. 2012. SWR22519 Worcestershire Historic Farmsteads Characterisation Project (The West Midlands Farmsteads and Landscapes Project).
- (3) Bibliographic reference: Lake, J and B, Edwards. 2010. West Midlands SWR22520 Farmsteads and Landscapes Project Regional Statement.
- (4) Bibliographic reference: Lake, J, Hathaway, E, Mindykowski, A and Robson SWR22523 Glyde, S. 2014. Worcestershire Farmsteads Guidance: Part 1 Farmsteads Assessment Framework.
- (5) Bibliographic reference: Lake, J, Mindykowski, A and Robson Glyde, S. 2014. SWR22524 Worcestershire Farmsteads Guidance: Part 2 Worcestershire Farmsteads Character Statement.
- (6) Personal Comment: Hathaway, E. 2007 2013. Worcestershire Historic SWR22517 Farmsteads and Landscapes Project Personal Comments.

### Location

National Grid Reference - Not recorded

### **Administrative Areas**

Civil Parish Aldington, Wychavon, Worcestershire

Associated Designations - None Recorded





Report prepared by Worcestershire HER. Tel 01905 765560 or email archaeology@worcestershire.gov.uk. Information valid for three months from date of production.

### **Associated Historic Landscape Character Records - None Recorded**

**Related Monuments** 

WSM59375 Totterdown (Parks Farm), Aldington Hierarchical

### Finds recorded in associated Event records

### **Associated Events/Activities**

The Historic Buildings of Worcestershire and Historic Farmstead Characterisation Project (Event - Survey. Ref: WSM43249)





Report prepared by Worcestershire HER. Tel 01905 765560 or email archaeology@worcestershire.gov.uk. Information valid for three months from date of production.

HER Number Site Name Record Type

WSM53156 Outbuildings south of The Manor House and Monument

Aldington Court, Aldington

### **Monument Types and Dates**

FARMSTEAD (17TH CENTURY AD to 21ST CENTURY AD - 1601 AD to 2050 AD)

### Description

Outbuildings, including a possible glasshouse, identified from the 2nd Edition OS map. These buildings are within the boundaries of the Manor House and Court. There appears to be a shed or some other outbuilding on the modern OS map, however it is unclear as to whether this is the same building seen on the 2nd Edition OS map. The glasshouse does not remain. [7][8]

The Manor House and Aldington Court, Aldington. Partially extant 17th century listed farmstead with unconverted buildings. Loose courtyard with L-plan range plus detached buildings to the third side of the yard. Additional, prominent detached elements to the main plan, including a smaller secondary yard. The farmhouse is attached to the agricultural range. There has been a partial loss (less than 50%) of traditional buildings. Located within or in association to a village. Large modern sheds are located to the side of the site. [1][2]

West Midlands Farmsteads and Landscapes Project Regional Statement [3]

Worcestershire Farmsteads Guidance: Part 1 Farmsteads Assessment Framework and Part 2 Worcestershire Farmsteads Character Statement [4][5]

Farmhouse: 17th century. Ashlar and stucco on stone, slate roof. Working building(s): 17th century. Coursed rubble, tile roof. Aldington Court appears to have become the service wing of the Manor House when the latter was constructed. Remodelled in the 19th century [6]

#### Sources

(1)	Digital archive: Gough, E. 2006. Worcestershire Historic Farmsteads and	SWR9231
	Landscapes Project - GIS Layer. Worcestershire Historic Environment and	
	Archaeolog. PRN2964	

- (2) Bibliographic reference: Hathaway, E, Lake, J and A, Mindykowski. 2012. SWR22519 Worcestershire Historic Farmsteads Characterisation Project (The West Midlands Farmsteads and Landscapes Project).
- (3) Bibliographic reference: Lake, J and B, Edwards. 2010. West Midlands SWR22520 Farmsteads and Landscapes Project Regional Statement.
- (4) Bibliographic reference: Lake, J, Hathaway, E, Mindykowski, A and Robson SWR22523 Glyde, S. 2014. Worcestershire Farmsteads Guidance: Part 1 Farmsteads Assessment Framework.
- (5) Bibliographic reference: Lake, J, Mindykowski, A and Robson Glyde, S. 2014. SWR22524 Worcestershire Farmsteads Guidance: Part 2 Worcestershire Farmsteads Character Statement.
- (6) Personal Comment: Hathaway, E. 2007 2013. Worcestershire Historic SWR22517 Farmsteads and Landscapes Project Personal Comments.
- (7) Map: Ordnance Survey. 2003. Digital 2nd Edition OS Map (Original SWR9687 scale:25"(1:2500)). Landmark Digital.



Report prepared by Worcestershire HER. Tel 01905 765560 or email archaeology@worcestershire.gov.uk. Information valid for three months from date of production.

(8) Personal Comment: Cornah T. Various. Personal comment.

SWR19945

Location

**National Grid Reference** 

SP 0647 4401 Sheet No. SP04SE

**Administrative Areas** 

Civil Parish Aldington, Wychavon, Worcestershire

**Associated Designations - None Recorded** 

Associated Historic Landscape Character Records - None Recorded

**Related Monuments** 

WSM60806 The Manor House and Aldington Court,

Hierarchical

Aldington

### Finds recorded in associated Event records

### **Associated Events/Activities**

The Historic Buildings of Worcestershire and Historic Farmstead Characterisation Project (Event - Survey. Ref: WSM43249)



# Worcestershire Archive and Archaeology Service Event Short Report



Report prepared by Worcestershire HER. Tel 01905 765560 or email archaeology@worcestershire.gov.uk. Information valid for three months from date of production.

14/01/2014 Number of records: 19

Event no.	Event Name	Event Type	Organisation	Date of work	<b>Grid Reference</b>
WSM30142	Fieldwalking in 2000, West of Badsey Brook, Aldingham	Event - Survey	Worcestershire Archaeological Service	2000	SP 0671 4336
WSM30330	Fieldwalking in 2000, West of Badsey Brook, Aldington	Event - Survey		2000	SP 0673 4336
WSM31959	Watching Brief in 2002, Badsey Road and Broadway Road scheme, Evesham	Event - Intervention	Worcestershire Archaeological Service	2002	SP 0568 4331
WSM32041	Watching Brief in 2002, Badsey Road and Broadway Road, Sector 2, Evesham	Event - Intervention		2002	SP 0575 4362
WSM32219	Romano-British Pottery in Aldington to west of Badsey village	Event - Interpretation		2003	SP 0672 4336
WSM32297	Archaeological Recording in 2003, The Cider Mill, Aldington	Event - Survey		2003	SP 0640 4410
WSM32616	Unstratified Finds in 1999-2000, Field Adjacent to Monks Path, Alding	Event - Interpretation		1999	SP 0656 4342
WSM32626	Unstratified Finds in 2000, Fox Hill, Badsey	Event - Interpretation		2000	SP 0656 4342
WSM34735	Find of Romano-British artefacts, Debden, Offenham	Event - Interpretation		1887	SP 0564 4547
WSM35579	Alluvial Archaeobiota at Three Locations on the River Avon	Event - Intervention		1985	SP 0207 4470
WSM39482	Site visit in 2002 to cider press in Aldington	Event - Survey			SP 0640 4410
WSM42092	Desk Based Assessment in 2008, Land at Offenham Road, Evesham	Desk Based Assessmen		2008	SP 0501 4422
WSM42432	Building Recording in 2010, Graces Barn and Forge, Mill Lane	Event - Survey		2010	SP 0644 4406
WSM45788	Evaluation in 2011 on land to the rear of Aldington House, Aldington	Event - Intervention	One Ten Archaeology	2011	



Event no.	Event Name	Event Type	Organisation	Date of work	Grid Reference
WSM46080	Building Recording at Aldington Barn, Aldington Manor in 2012	Event - Survey	One Ten Archaeology		SP 0647 4404
WSM46081	Building Recording of Millstone Cottage (East range), Aldington Manor in 2012	Event - Survey	One Ten Archaeology		SP 0650 4404
WSM47456	Ongoing Desk Based Assessment at Aldington Lodge, Aldington	Desk Based Assessmen	Heritage Collective LLP		SP 0524 4444
WSM56927	Archaeological Desk-Based Assessment, Aldington Lodge, Evesham, Worcestershire	Desk Based Assessmen	Heritage Collective LLP	2013	
WSM56928	Geophysical Survey at land at Aldington Lodge, Evesham	Event - Survey	GSB Prospection	2013	SP 0525 4447



## **Worcestershire Archive and Archaeology Service**

## **Event Full Report**

Report prepared by Worcestershire HER. Tel 01905 765560 or email archaeology@worcestershire.gov.uk. Information valid for three months from date of production.

14/01/2014 Number of records: 19

WSM Reference WSM30142

Event Name Fieldwalking in 2000, West of Badsey Brook, Aldingham

**Dates** 11/10/2000

**Project Details** 

**Event/Activity Types** 

Field Survey/Field Walking

Organisation that carried out the work

Worcestershire Archaeological Service

Finds and Environmental Da	ta
----------------------------	----

Times and Environmental Bata		Specialist	
Find No.	Type (quantity) and Date.	Material	Report
FWR3518	Pottery (>10) (ROMAN - 43 AD to 410 AD)	CLAY	No

FWR3519 Pottery (1) (MEDIEVAL - 1066 AD to 1539 AD) CLAY No

FWR3520 TILE (1) (19TH CENTURY AD to 20TH CENTURY AD - 1900 AD to CERAMIC No

2000 AD)

Location

**Grid Reference** 

SP 0671 4336 Sheet No. SP04SE

**Administrative Areas** 

Civil Parish Aldington, Wychavon, Worcestershire

Description

12 x Severn Valley Ware. 1 Jar rim 2-4thC; 2 x Reduced Severn Valley Ware, body sherds; 2 x black burnish ware sherds, 1 Small rim from jar; 1 x ?med sherd, Very sandy fabric; 1 x modern tile [1]

Sources

(1\*) Unpublished document: Worcestershire Archaeological Service. 2000. SWR8537 Enquiry Number 00/11. WAS Finds Enquiry Form.

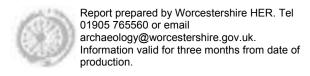
Associated Monuments

WSM02739 Romano-British Occupation, Allotments, West of Badsey (Monument WSM02739)



Name: Fieldwalking in 2000, West of Badsey Brook,

Aldington



WSM Reference WSM30330

Event Name Fieldwalking in 2000, West of Badsey Brook, Aldington

**Dates** 01/01/2000 - 31/12/2000, at some time (2000)

**Project Details** 

**Event/Activity Types** 

Field Survey/Field Walking

Organisation that carried out the work - None Recorded

Finds and Environmental Data Specialist				
Find No.	Type (quantity) and Date.	Material	Report	
FWR7734	Pottery (>10) (ROMAN - 43 AD to 410 AD)	CLAY	Yes	
FWR7735	Pottery (1) (EARLY NEOLITHIC to LATE IRON AGE - 4000 BC to 42 AD)	CLAY	No	
FWR7736	TILE (1) (ROMAN - 43 AD to 410 AD)	CERAMIC	Yes	
FWR7737	TILE (1) (18TH CENTURY AD to 20TH CENTURY AD - 1800 AD to 1999 AD)	CERAMIC	Yes	

### Location

**Grid Reference** 

SP 0673 4336 Sheet No. SP04SE

**Administrative Areas** 

Civil Parish Aldington, Wychavon, Worcestershire

Description

Roman and modern pottery was recovered, along with a sherd of possible prehistoric pottery.[1]

**Sources** 

(1\*) Record card: Jerram, T. 2000. Enquiry Number 00/13 - Fieldwalking Finds, SWR8707 West of Badsey. WAS Finds Enquiry Form.

### **Associated Monuments**

WSM02740 Site of Possible Romano-British Occupation, Black Banks, Badsey. (Monument WSM02740)



Name: Watching Brief in 2002, Badsey Road and Broadway

Road scheme, Evesham



Report prepared by Worcestershire HER. Tel 01905 765560 or email archaeology@worcestershire.gov.uk. Information valid for three months from date of production.

WSM Reference WSM31959

Event Name Watching Brief in 2002, Badsey Road and Broadway Road scheme, Evesham

**Dates** 01/01/2002 - 31/12/2002, at some time (2002)

**Project Details** 

**Event/Activity Types** 

Archaeological Intervention/Watching Brief

Organisation that carried out the work

Worcestershire Archaeological Service

Finds and Environmental Data			
Find No.	Type (quantity) and Date.	Material	Specialist Report
FWR11931	TILE (>10) (POST MEDIEVAL to 21ST CENTURY AD - 1540 AD to 2050 AD)	CLAY	No
FWR11932	BRICK (Unknown) (LATE 11TH CENTURY AD to 19TH CENTURY AD - 1066 AD to 1900 AD)	CLAY	No
FWR11933	VESSEL (Unknown) (POST MEDIEVAL to 21ST CENTURY AD - 1540 AD to 2050 AD)	GLASS	No
FWR11934	CLAY PIPE (SMOKING) (Unknown) (POST MEDIEVAL to 21ST CENTURY AD - 1540 AD to 2050 AD)	CLAY	No
FWR11935	FLOWER POT (Unknown) (POST MEDIEVAL to 21ST CENTURY AD - 1540 AD to 2050 AD)	CLAY	No
FWR11936	UNIDENTIFIED OBJECT (Unknown)	IRON	No

### Location

**Grid Reference** 

SP 0568 4331 Sheet No. SP04SE

**Administrative Areas** 

Civil Parish Aldington, Wychavon, Worcestershire
Civil Parish Evesham, Wychavon, Worcestershire

Description

Finds of Roman to modern date were recovered from an easement strip along the route. All of the finds data is held in this record as the report does not separate allocate finds to area/fields along the route.[1]

Note:This is the parent activity for the whole project, each field/area along the route has its own WSM number. OR 05/03/2007

### **Sources**

(1\*) Bibliographic reference: Goad, J and Darch, E. 2002. Archaeological watching SWR939 brief at Badsey Road and Broadway Road, Evesham, Worcestershire. Archaeological Service - Worcestershire County Council. Download



Name: Watching Brief in 2002, Badsey Road and Broadway Road scheme, Evesham



Report prepared by Worcestershire HER. Tel 01905 765560 or email archaeology@worcestershire.gov.uk. Information valid for three months from date of production.

Name: Watching Brief in 2002, Badsey Road and Broadway

Road, Sector 2, Evesham



Report prepared by Worcestershire HER. Tel 01905 765560 or email archaeology@worcestershire.gov.uk. Information valid for three months from date of production.

WSM Reference WSM32041

Event Name Watching Brief in 2002, Badsey Road and Broadway Road, Sector 2, Evesham

**Dates** 01/01/2002 - 31/12/2002, at some time (2002)

**Project Details** 

**Event/Activity Types** 

Archaeological Intervention/Watching Brief

Organisation that carried out the work - None Recorded

### Finds and Environmental Data - None Recorded

### Location

#### **Grid Reference**

SP 0575 4362 Sheet No. SP04SE

### **Administrative Areas**

Civil Parish Aldington, Wychavon, Worcestershire
Civil Parish Evesham, Wychavon, Worcestershire

### Description

No archaeological features or deposits were observed. Finds information has not been separated according to each area of the pipeline, therefore all the finds data is in the parent activity WSM31959.[1]

All information contained in report [2]

#### **Sources**

(1\*) Bibliographic reference: Goad, J and Darch, E. 2002. Archaeological watching SWR939 <u>Download</u> brief at Badsey Road and Broadway Road, Evesham, Worcestershire.

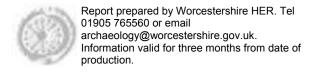
Archaeological Service - Worcestershire County Council.

(2) Personal Comment: Hancox Emma. 2005-present. Comment on setting SWR9926 up/editing record. Historic Environment and Archaeology Service.



Name: Romano-British Pottery in Aldington to west of

Badsey village



WSM Reference WSM32219

Event Name Romano-British Pottery in Aldington to west of Badsey village

**Dates** 01/01/2003, post (2003)

**Project Details** 

**Event/Activity Types** 

Find Interpretation/Findspot

Organisation that carried out the work - None Recorded

**Finds and Environmental Data** 

Find No. Type (quantity) and Date.

Specialist
Report

FWR6723 Pottery (3) (ROMAN - 43 AD to 410 AD) CLAY No

Location

**Grid Reference** 

SP 0672 4336 Sheet No. SP04SE

**Administrative Areas** 

Civil Parish Aldington, Wychavon, Worcestershire

Description

Romano-British pottery found by packing sheds on W side of Badsey Brook just over weir and footbridge, in Parish of Aldington but near to Badsey village, in January 2003.

1x sherd Black Burnished Ware

1x sherd of Roman(?) - similar to Severn Valley but more inclusions.

1x sherd Severn Valley Ware

Sources

(1\*) Correspondence: Overton, D. 2003. Finds Enquiry Form for Romano-British SWR10670 Pottery in Aldington to W of Badsey village.

### **Associated Monuments**

WSM02739 Romano-British Occupation, Allotments, West of Badsey (Monument WSM02739)



Name: Archaeological Recording in 2003, The Cider Mill, Aldington



Report prepared by Worcestershire HER. Tel 01905 765560 or email archaeology@worcestershire.gov.uk. Information valid for three months from date of production.

WSM Reference WSM32297

Event Name Archaeological Recording in 2003, The Cider Mill, Aldington

**Dates** 01/01/2003 - 31/12/2003, at some time (2003)

**Project Details** 

**Event/Activity Types** 

Field Survey/Building Recording

Organisation that carried out the work - None Recorded

### Finds and Environmental Data - None Recorded

### Location

**Grid Reference** 

SP 0640 4410 Sheet No. SP04SE

**Administrative Areas** 

Civil Parish Aldington, Wychavon, Worcestershire

### Description

The archaeological recording consisted of a photographic record and observations on a trench excavated around the south, west and north sides of the building. No archaeological features or finds were identified. The building consists of three bays with pitched tile roof and walls of varied construction. The cider press lay at the south end of the building, and there was clear evidence that it has been rbuilt in the 20th century. The roof joists are not reused and there was evidence of repair during its lifetime. There were no fixtures or fittings to indicate an earlier or alternative use of the building. Nor was there any evidence for a cider mill, as distinct from the press. The exact date of the building is unclear but it is probably of the late 18th or early 19th century. It was probably built as a barn or cartshed, but it was known to be part of a smithy in the late 19th century. The cider press is probably 20th century [1]

### Sources

(1\*) Bibliographic reference: Vaughan Tom. 2003. Archaeological Recording, The SWR9416 <u>Download</u> Cider Mill, Aldington. Archaeological Service - Worcestershire County Council.

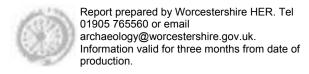
#### **Associated Monuments**

WSM30729 Timber Framed Outbuilding with Cider Press, Aldington. (Building WSM30729)



Name: Unstratified Finds in 1999-2000, Field Adjacent to

Monks Path, Alding



WSM Reference WSM32616

Event Name Unstratified Finds in 1999-2000, Field Adjacent to Monks Path, Alding

**Dates** 06/11/1999 - 27/01/2000, at some time (1999)

**Project Details** 

**Event/Activity Types** 

Find Interpretation/Findspot

Organisation that carried out the work - None Recorded

**Finds and Environmental Data** 

Find No. Type (quantity) and Date.

Specialist
Report

FWR2429 Pottery (6-10) (ROMAN - 43 AD to 410 AD) CLAY No

Location

**Grid Reference** 

SP 0656 4342 Sheet No. SP04SE

**Administrative Areas** 

Civil Parish Aldington, Wychavon, Worcestershire

Description

Pottery finds identified as follows [1].

Five sherds of Severn Valley Ware (Fabric 12), 1st to 4th century.

Two sherds Severn Valley Ware (Orabge)

One sherd of Reduced Severn Valley Ware.

**Sources** 

(1\*) Record card: Darch Erica. 2003. Unstratified Finds from Fox Hill, Badsey. SWR1872 WHEAS Finds Enquiry Form 06/03. Sites 1&6

### **Associated Monuments**

Awaiting WSM Monument record added during HBSMR data migration ... (To be determined Awaiting WSM No.)



Name: Unstratified Finds in 2000, Fox Hill, Badsey



Report prepared by Worcestershire HER. Tel 01905 765560 or email archaeology@worcestershire.gov.uk. Information valid for three months from date of production.

**WSM Reference** WSM32626

Event Name Unstratified Finds in 2000, Fox Hill, Badsey

05/01/2000 - 05/01/2000, at some time (2000) **Dates** 

**Project Details** 

**Event/Activity Types** 

Find Interpretation/Findspot

Organisation that carried out the work - None Recorded

**Finds and Environmental Data** 

**Specialist** Find No. Type (quantity) and Date. Material Report

FWR2416 Pottery (2) (ROMAN - 43 AD to 410 AD) **CLAY** No

Location

**Grid Reference** 

SP 0656 4342 Sheet No. SP04SE

**Administrative Areas** 

Civil Parish Aldington, Wychavon, Worcestershire

Description

Surface finds identified as follows [1].

One sherd of Severn Valley Ware (Fabric 12 Orange).

One sherd of Reduced Severn Valley Ware (Fabric 12.1 Grey)

Sources

(1\*) Record card: Darch Erica. 2003. Unstratified Finds from Fox Hill, Badsey. SWR1872

WHEAS Finds Enquiry Form 06/03. Site 11

### **Associated Monuments**

Awaiting WSM Monument record added during HBSMR data migration ... (To be determined Awaiting WSM



Name: Find of Romano-British artefacts, Debden, Offenham



Report prepared by Worcestershire HER. Tel 01905 765560 or email archaeology@worcestershire.gov.uk. Information valid for three months from date of production.

WSM Reference WSM34735

Event Name Find of Romano-British artefacts, Debden, Offenham

**Dates** 01/01/1887, post (1887)

**Project Details** 

**Event/Activity Types** 

Find Interpretation/Findspot

Organisation that carried out the work - None Recorded

Finds and Environmental Data  Specialist				
Find No.	Type (quantity) and Date.	Material	Report	
FWR427	Pottery (Unknown) (ROMAN - 43 AD to 410 AD)	CLAY	No	
FWR1970	COIN (3) (ROMAN - 43 AD to 410 AD)	COPPER ALLOY	No	
FWR1971	WORKED OBJECT (1) (ROMAN - 43 AD to 410 AD)	STONE	No	
FWR1972	TILE (Unknown) (ROMAN - 43 AD to 410 AD)	CERAMIC	No	
FWR9387	HUMAN REMAINS (Unknown) (ROMAN - 43 AD to 410 AD)	BONE	No	

### Location

#### **Grid Reference**

SP 0564 4547 Sheet No. SP04NE

### **Administrative Areas**

Civil Parish Aldington, Wychavon, Worcestershire
Civil Parish Offenham, Wychavon, Worcestershire

### Description

In 1887 20 skeletons were found near Faulk Mill, They were discovered in black earth overlying a bed of gravel that was being worked for road material and in the same earth were found some copper or bronze Roman coins. Cox site 26. Surface finds incl pottery, 2 complete pots, sherds incl Samian. Flue tiles, Coins of Trajan to Constans, Quern frag. [1][2]

#### **Sources**

- (1\*) Bibliographic reference: Cox, B G. 1967. Romano-British Occupation Sites in SWR2018 the Vale of Evesham. Vale of Evesham Historical Society Vol.1. 11-16
- (2) Bibliographic reference: Page, W. 1913. A History of the County of Worcester: SWR2428 Volume III. Victoria County History. 420-421 <a href="http://www.british-history.ac.uk/catalogue.asp?gid=37">http://www.british-history.ac.uk/catalogue.asp?gid=37</a>

### **Associated Monuments**

WSM02827 Romano-British Cemetery (Conjectural Area), Faulks Mill, Offenham (Monument WSM02827)



Name: Alluvial Archaeobiota at Three Locations on the River Avon



Report prepared by Worcestershire HER. Tel 01905 765560 or email archaeology@worcestershire.gov.uk. Information valid for three months from date of production.

WSM Reference WSM35579

Event Name Alluvial Archaeobiota at Three Locations on the River Avon

**Dates** 01/01/1985 - 31/12/2006, at some time (1985)

**Project Details** 

**Event/Activity Types** 

**Environmental Intervention/Sample** 

Organisation that carried out the work - None Recorded

Finds and Environmental Data			Specialist
Find No.	Type (quantity) and Date.	Material	Report
FWR9413	ALLUVIUM (Unknown) (BRONZE AGE - 2350 BC to 801 BC)		Yes
FWR9414	ANIMAL REMAINS (Unknown) (BRONZE AGE - 2350 BC to 801 BC)	BONE	Yes
FWR9415	PLANT MACRO REMAINS (Unknown) (BRONZE AGE - 2350 BC to 801 BC)		Yes
FWR9416	MARINE MOLLUSCA REMAINS (Unknown) (BRONZE AGE - 2350 BC to 801 BC)	) SHELL	Yes

#### Location

### **Grid Reference**

SP 0207 4470 Sheet No. SP04SW

### **Administrative Areas**

Civil Parish Evesham, Wychavon, Worcestershire

### Description

Analysis of alluvial archaeobiota at three sites of the River Avon. The analysis dealt with material, mostly of Bronze Age date [1].

The work is of a highly specialised nature and the report does not contain a summary.

### Sources

(1\*) Bibliographic reference: Whitehead, P F. 2006. The Alluvial Archaeobiota of the Worcestershire River Avon. Worcestershire Biological Records Centre. 24

### **Associated Monuments**

Awaiting WSM Monument record added during HBSMR data migration ... (To be determined Awaiting WSM No.)



Name: Site visit in 2002 to cider press in Aldington



Report prepared by Worcestershire HER. Tel 01905 765560 or email archaeology@worcestershire.gov.uk. Information valid for three months from date of production.

WSM Reference WSM39482

Event Name Site visit in 2002 to cider press in Aldington

No dates recorded

**Project Details** 

**Event/Activity Types** 

Field Survey/Field Observation

Organisation that carried out the work - None Recorded

### Finds and Environmental Data - None Recorded

### Location

**Grid Reference** 

SP 0640 4410 Sheet No. SP04SE

**Administrative Areas** 

Civil Parish Aldington, Wychavon, Worcestershire

Description

Site visit to timber framed cider press in Aldington, prior to possible conversion. Four black and white photos show internal and external views. [1]

**Sources** 

(1\*) Photograph: Glyde, M. 2002. General shots of cider press. BW prints. SWR9402

### **Associated Monuments**

WSM30729 Timber Framed Outbuilding with Cider Press, Aldington. (Building WSM30729)



Name: Desk Based Assessment in 2008, Land at Offenham

Road, Evesham



Report prepared by Worcestershire HER. Tel 01905 765560 or email archaeology@worcestershire.gov.uk. Information valid for three months from date of production.

WSM Reference WSM42092

Event Name Desk Based Assessment in 2008, Land at Offenham Road, Evesham

**Dates** 01/01/2008 - 31/12/2008, at some time (2008)

**Project Details** 

**Event/Activity Types** 

Desk Based Assessment/Assessment

Organisation that carried out the work - None Recorded

### Finds and Environmental Data - None Recorded

### Location

**Grid Reference** 

SP 0501 4422 Sheet No. SP04SE

**Administrative Areas** 

Civil Parish Aldington, Wychavon, Worcestershire
Civil Parish Evesham, Wychavon, Worcestershire

Description

Desk based assessment undertaken by RPS Planning and Development prior to the development of the site for residential use.[1]

#### Sources

(1\*) Unpublished document: Unknown. 2008. Archaeological Desk-Based Assessment of Land at Offenham Road, Evesham, Worcestershire. RPS Consultants.

SWR11865

**Download** 



Name: Building Recording in 2010, Graces Barn and Forge,

Mill Lane



Report prepared by Worcestershire HER. Tel 01905 765560 or email archaeology@worcestershire.gov.uk. Information valid for three months from date of production.

WSM Reference WSM42432

Event Name Building Recording in 2010, Graces Barn and Forge, Mill Lane

**Dates** 01/01/2010 - 31/12/2010, at some time (2010)

**Project Details** 

**Event/Activity Types** 

Field Survey/Building Recording

Organisation that carried out the work - None Recorded

Finds and Environmental Data - None Recorded

Location

**Grid Reference** 

SP 0644 4406 Sheet No. SP04SE

**Administrative Areas** 

Civil Parish Aldington, Wychavon, Worcestershire

### Description

A programme of historical building recording was undertaken in July 2010 at farmyard buildings called 'Grace's Barn' and 'The Forge', The Hopkilns, Mill Lane, Aldington, Worcs. The survey revealed that these buildings share walling details with a large triple-barn on the south side of the farmyard and the single storey building on the east. Construction methods used in the roof of the triple barn and a stone on the east building dated 1742 suggest a major building programme in the middle of the C18th. The Inclosure award plan supports this date showing that 'graces Barn and 'The Forge' were already established by 1808. 'Grace's Barn was originally divided into four bays each with its own door to the farmyard and clearly designed as stables. Doors opposite the west and east doors give access for horses to Mill Lane along the north side. The eastern bay retains its stone paving which defines a cross-passage and stock pen at the east end of the building. Later brick paving in the south-eastern part is probably associated with the inserted doorway to 'The Forge' during later alterations to the building perhaps reflecting a change of use. In more recent times most of the western bay has been partitioned off by a breeze-block wall to form a garage for the adjacent property. The 'Forge' was originally of two storeys; the limestone 'benches' along the west and east walls are the remains of mangers, the timber parts removed, and identifies the building as the cow-shed, with the first floor probably used for hay storage. The removal of the first floor and other changes reflect a time when the function of the building changed to the housing and maintenance of large machinery. [1]

#### **Sources**

(1\*) Unpublished document: Cook, S. and Atherton, J. 2010. Historic building recording at Aldington Manor Farm Buildings. 110 Archaeology.

SWR12601

### **Associated Monuments**

WSM39824 Farm Buildings, Manor House, Aldington (Building WSM39824)



Name: Evaluation in 2011 on land to the rear of Aldington

House, Aldington



Report prepared by Worcestershire HER. Tel 01905 765560 or email archaeology@worcestershire.gov.uk. Information valid for three months from date of production.

WSM Reference WSM45788

Event Name Evaluation in 2011 on land to the rear of Aldington House, Aldington

**Dates** 27/06/2011 - 30/06/2011, between (2011)

**Project Details** 

### **Event/Activity Types**

Archaeological Intervention/Evaluation

### Organisation that carried out the work

One Ten Archaeology

Finds and Environmental Data				
Find No.	Type (quantity) and Date.	Material	Specialist Report	
FWR1180	Pottery (1) (18TH CENTURY AD - 1701 AD to 1800 AD)	FIRED CLAY	No	
FWR1180	1 UNIDENTIFIED OBJECT (Small quantity)	METAL	No	
FWR1180	2 HINGE (1) (19TH CENTURY AD - 1801 AD to 1900 AD)	METAL	No	
FWR1180	BOLT (LOCK) (1) (19TH CENTURY AD - 1801 AD to 1900 AD)	METAL	No	
FWR1180	5 CHAIN (1) (19TH CENTURY AD - 1801 AD to 1900 AD)	METAL	No	

#### Location

**Grid Reference - Not recorded** 

#### **Administrative Areas**

Civil Parish Aldington, Wychavon, Worcestershire

### Description

In June 2011 an archaeological investigation comprising 6 trenches totalling 90 linear metres, was carried out to the rear of Manor Court, Mill Lane, Aldington. Trench 1, to the north of the building, contained a rough stone surface interpreted as a farm track and a single sherd of 18th century pottery overlying this dates the construction and use of the track. The track was overlain by building debris which may be the result of major construction work associated with the erection of a barn during the 18th century. Trenches 2-6, to the south of the building, contained two further stone surfaces of similar construction, also interpreted as farm tracks. Various metal objects, dated stylistically and some unidentified, were retirieved from the trenches on the south side of the barn. No remains associated with 14th century great range documented as built by Abbot Roger Zatton (1380-1418) were revealved.[1]

### **Sources**

(1\*) Unpublished document: Cook, S.. 2011. Land to the Rear of Manor Court, Mill SWR20312 Lane, Aldington, Worcs. Archaeological Evaluation. 110 Archaeology.

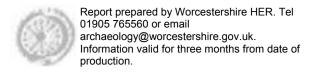
#### **Associated Monuments**

WSM46156 Buried surfaces to north and south of building at Manor Court, Mill Lane, Aldington (Monument WSM46156)



Name: Building Recording at Aldington Barn, Aldington

Manor in 2012



WSM Reference WSM46080

Event Name Building Recording at Aldington Barn, Aldington Manor in 2012

**Dates** 01/06/2013 - 31/07/2013, between

**Project Details** 

**Event/Activity Types** 

Field Survey/Building Recording

Organisation that carried out the work

One Ten Archaeology

Finds and Environmental Data - None Recorded

Location

**Grid Reference** 

SP 0647 4404 Sheet No. SP04SE

**Administrative Areas** 

Civil Parish Aldington, Wychavon, Worcestershire

### Description

In June 2012 a programme of historic building recording was carried out at Aldington triple barn and the adjacent east range (Millstone Cottage). The survey discovered a medieval barn of at least an eight bay masonry building. This fits perfectly with the documented date for the Grange built by Abbot Roger Zatton of Evesham at Aldington in the late 14th century. The current 21st century development will see both the barn and the east range preserved for posterity through a conversion to residential [1].

#### Sources

(1) Unpublished document: Cook. S & Atherton. J. 2012. Aldington Manor Farm SWR21778 Buildings Triple Barn and East Range, Mill Lane, Aldington. 110 Archaeology.



Name: Building Recording of Millstone Cottage (East range), Aldington Manor in 2012



Report prepared by Worcestershire HER. Tel 01905 765560 or email archaeology@worcestershire.gov.uk. Information valid for three months from date of production.

WSM Reference WSM46081

Event Name Building Recording of Millstone Cottage (East range), Aldington Manor in 2012

**Dates** 01/06/2013 - 31/07/2013, between

**Project Details** 

**Event/Activity Types** 

Field Survey/Building Recording

Organisation that carried out the work

One Ten Archaeology

Finds and Environmental Data - None Recorded

Location

**Grid Reference** 

SP 0650 4404 Sheet No. SP04SE

**Administrative Areas** 

Civil Parish Aldington, Wychavon, Worcestershire

### Description

This one-and-a-half storey Millstone Cottage was built of lias rubble with limestone dressing within the farmyard complex at the rear of Manor Court during 1754, along the eastern range and attached to the large nine bay stone barn which was constructed in 1745, known now as the Triple Barn. In the 1970 the east range (the existing Millstone Cottage had been inserted by use of an extention into the 18th century barn with 19th century brick additions. The current 21st century development will see both the barn and the east range preserved for posterity through conversion to residential property.

### **Sources**

(1) Unpublished document: Cook. S & Atherton. J. 2012. Aldington Manor Farm SWR21778 Buildings Triple Barn and East Range, Mill Lane, Aldington. 110 Archaeology.

### **Associated Monuments**

WSM38055 Barn to the rear of Manor House, Village Street, Aldington (Building WSM38055) WSM48276 East Range (Millstone Cottage), Aldington Manor, Aldington (Building WSM48276)



Name: Ongoing Desk Based Assessment at Aldington

Lodge, Aldington



Report prepared by Worcestershire HER. Tel 01905 765560 or email archaeology@worcestershire.gov.uk. Information valid for three months from date of production.

WSM Reference WSM47456

Event Name Ongoing Desk Based Assessment at Aldington Lodge, Aldington

No dates recorded

**Project Details** 

**Event/Activity Types - None recorded** 

Organisation that carried out the work

Heritage Collective LLP

Finds and Environmental Data - None Recorded

Location

**Grid Reference** 

SP 0524 4444 Sheet No. SP04SE

**Administrative Areas** 

Civil Parish Aldington, Wychavon, Worcestershire

Description

Reduced HER search and WSM number issued to N. Garland on 14/01/2013

Sources - None recorded



Name: Archaeological Desk-Based Assessment, Aldington Lodge, Evesham, Worcestershire



Report prepared by Worcestershire HER. Tel 01905 765560 or email archaeology@worcestershire.gov.uk. Information valid for three months from date of production.

WSM Reference WSM56927

Event Name Archaeological Desk-Based Assessment, Aldington Lodge, Evesham, Worcestershire

**Dates** 01/04/2013 - 01/05/2013, at some time (2013)

**Project Details** 

**Event/Activity Types - None recorded** 

Organisation that carried out the work

Heritage Collective LLP

Finds and Environmental Data - None Recorded

Location

Grid Reference - Not recorded

### **Administrative Areas**

Civil Parish Aldington, Wychavon, Worcestershire

### Description

The site known as Aldington Lodge, Evesham is proposed for redevelopment. The application site has been shown to have a moderate potential for Later Prehistoric activity principally relating to settlement throughout this period. There is also a low to moderate potential for Roman and medieval activity relating to sparse rural activities within this area and a low to moderate potential for encountering evidence for the post medieval land use in the form of removed field boundaries. This assessment suggests a low potential for remains of other period to survive on site.

Existing impacts on any surviving archaeological deposits and features will mainly derive from the use of the land as an orchard and for cultivation from the 20th century onwards which is likely to have horizontally truncated below ground strata. This includes the cutting of field boundaries across the application site.

On the basis of the available evidence, it is the conclusion of this report that an archaeological watching brief be carried out on intrusive groundwork's associated with the proposed development. This work can safely be secured by a suitably worded condition attached to the consented application

### **Sources**

(1) Unpublished document: Nick Garland. 2013. Archaeological Desk-Based Assessment Aldington Lodge. Evesham. Worcestershire. ?.

SWR22575



Name: Geophysical Survey at land at Aldington Lodge,

Evesham



Report prepared by Worcestershire HER. Tel 01905 765560 or email archaeology@worcestershire.gov.uk. Information valid for three months from date of production.

WSM Reference WSM56928

Event Name Geophysical Survey at land at Aldington Lodge, Evesham

**Dates** 14/10/2013 - 15/10/2013, between (2013)

**Project Details** 

**Event/Activity Types - None recorded** 

Organisation that carried out the work

**GSB** Prospection

Finds and Environmental Data - None Recorded

### Location

#### **Grid Reference**

SP 0525 4447 Sheet No. SP04SE

### Administrative Areas - None recorded

### Description

No anomalies of archaeological interest were detected within the application area. Anomalies that have been classified as Uncertain Origin are likely to be attributable to former orchards. The remainder of the magnetic responses are of a modern origin and include a pipe and ferrous disturbance due to metal fencing.

### **Sources**

(1) Unpublished document: Wood, Emma. 2013. Geophysical Survey Report - SWR22576 Land at Aldington Lodge, Evesham. GSB Prospection.

